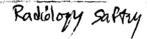
bx#233



HAROLD L. BRODE

DNA 6022F

OPERATION RANGER

Shots ABLE, BAKER, EASY, BAKER-2, FOX 25 JANUARY-6 FEBRUARY 1951



United States Atmospheric Nuclear Weapons Tests Nuclear Test Personnel Review

Prepared by the Defense Nuclear Agency as Executive Agency for the Department of Defense

> DARE# 23612

Destroy this report when it is no longer needed. Do not return to sender.

-

PLEASE NOTIFY THE DEFENSE NUCLEAR AGENCY, ATTN: STTI, WASHINGTON, D.C. 20305, IF YOUR ADDRESS IS INCORRECT, IF YOU WISH TO BE DELETED FROM THE DISTRIBUTION LIST, OR IF THE ADDRESSEE IS NO LONGER EMPLOYED BY YOUR ORGANIZATION.



UNCLASSIFIED								
	READ INSTRUCTIONS							
REPORT DOCUMENTATION PAGE	BEFORE COMPLETING FORM							
	SION NO. 3. RECIPIENT'S CATALOG NUMBER							
DNA 6022F								
4. TITLE (and Subtitio) OPERATION RANGER	5. TYPE OF REPORT & PERIOD COVERED							
SHOTS ABLE, BAKER, EASY, BAKER-2, FOX	Final Report							
25 January - 6 February 1951	6. PERFORMING ORG. REPORT NUMBER							
	JRB 2-816-03-423-00							
7. AUTHOR(s)	8. CONTRACT OR GRANT NUMBER(*)							
Carl Maag, Stephen Rohrer, Robert Shepanek	DNA 001-79-C-0473							
9. PERFORMING ORGANIZATION NAME AND ADDRESS	10. PROGRAM ELEMENT, PROJECT, TASK AREA & WORK UNIT NUMBERS							
JRB Associates								
8400 Westpark Drive	Subtask U99QAXMK506-08							
McLean, Virginia 22102	12. REPORT DATE							
Director 26 February 1982								
Defense Nuclear Agency 13. NUMBER OF PAGES								
Washington, DC 20305	182							
14. MONITORING AGENCY NAME & ADDRESS(If different from Controlling	Office) 15. SECURITY CLASS. (of this report)							
UNCLASSIFIED								
15a. DECLASSIFICATION/DOWNGRADING SCHEDULE								
	SCHEDULE N/A Since UNCLASSIFIED							
Approved for public release; distribution un 17. DISTRIBUTION STATEMENT (of the abetract entered in Block 20, if dif								
18. SUPPLEMENTARY NOTES This work was sponsored by the Defense Nucle B350079464 U99QAXMK50608 H2590D. For sale by	ar Agency under RDT&E RMSS Code y National Technical Information							
Service, Springfield, VA 22161.								
19. KEY WORDS (Continue on reverse side if necessary and identify by block number) RANGER FOX Special Weapons Command ABLE Nevada Proving Ground Los Alamos Scientific BAKER Test Group Laboratory EASY Scientific Tests Section Army Participation Group BAKER-2 Radiological Safety Section Army Participation Group								
BAKER-2 Radiological Safety Section 20. ABSYRACT (Continue on reverse side if necessary and identify by block number) This report describes the activities of DOD personnel, both military and civilian, in Operation RANGER, the first atmospheric nuclear weapons testing series, conducted in Nevada from 25 January to 6 February 1951. The RANGER series consisted of one high-explosive shot and five nuclear shots: ABLE, BAKER, EASY, BAKER-2, and FOX. DOD activities included scientific and diagnos- tic experiments, DOD air and land support activities, and radiological safety activities. In addition, radiological safety procedures were established and implemented to minimize the radiation exposures of test participants.								

18. SUPPLEMENTARY NOTES (Continued)

The Defense Nuclear Agency Action Officer, Lt. Col. H. L. Reese, USAF, under whom this work was done, wishes to acknowledge the research and editing contribution of numerous reviewers in the military services and other organizations in addition to those writers listed in block 7.

Fact Sheet

Defense Nuclear Agency Public Affairs Office Washington, D. C. 20305

Subject: Operation RANGER

Operation RANGER, the first series of atmospheric nuclear weapons tests conducted by the Atomic Energy Commission (AEC) at the Nevada Proving Ground (NPG), consisted of five nuclear detonations, all of which were airdrops. The operation also included one non-nuclear high-explosive test detonated two days before the first nuclear event. Operation RANGER lasted from 25 January through 6 February 1951 and involved approximately 360 Department of Defense (DOD) participants in air support services, scientific experiments, weather support, communications security, and observer activities. The series was intended to provide data for use in determining design criteria for nuclear devices scheduled for detonation at Operation GREENHOUSE, to be conducted at the Pacific Proving Ground from 7 April to 24 May 1951.

Department of Defense Involvement

Since RANGER was only a 13-day operation, the same units and participants performed the same duties throughout the series. The majority of the Department of Defense personnel at Operation RANGER took part in the air support services provided by the Air Support Section of the Test Group. Air Force personnel from the Special Weapons Command (SWC) and Headquarters, Air Force, conducted most of these activities. At each test event, air support activities included the airdrop of the nuclear device, cloud sampling, cloud tracking, aerial surveys of the terrain, and courier service. Air Force personnel also provided meteorological services and communications security and monitored worldwide radioactivity from the RANGER tests for the Atomic Energy Detection System.

Air Force participation at the RANGER shots involved personnel from:

- Headquarters, U.S. Air Force
- Air Research and Development Command
- Air Training Command
- Strategic Air Command
- Air Force Security Service
- Air Weather Service

- Air Force Cambridge Research Laboratory
- 4901st Support Wing (Atomic) (SWC)
- 4925th Special Weapons Group (SWC)
- 374th Reconnaissance Squadron (Very Long Range) Weather

• 1009th Special Weapons Squadron.

The Scientific Tests Section of the Test Group conducted experiments at each nuclear detonation. DOD personnel were involved in eight experiments at each shot except BAKER, where they took part in seven experiments. Of the 12 known DOD participants, six were from the Army Participation Group, an organization representing the Chief, Armed Forces Special Weapons Project. The other six were officers from the Army, Navy, and Air Force. Participants in these scientific experiments placed film badges, fabrics, and other materials and instruments in or around military fortifications constructed in the ground zero area. They retrieved the equipment after the detonation, when radiation levels had decreased and limited access into the shot area was permitted.

The number of observers at RANGER has been documented as 156, but only three of these are believed to have been military personnel.

Summaries of RANGER Nuclear Events

The accompanying table details specific information for each nuclear shot in the RANGER Series, and the accompanying map shows ground zero and the operations area. These five shots were of the same type, were detonated at the same site, and involved similar activities. Shot FOX, the last, was the largest shot and the only event not detonated on schedule. A one-day postponement was caused by an oil leak in the B-50 drop aircraft. Fired 1,435 feet above Frenchman Flat, Shot FOX had a yield of 22 kilotons. The initial radiation survey, conducted about one hour after the detonation, showed a maximum gamma intensity of 15.5 roentgens per hour (R/h) at ground zero and 8.0 R/h about 200 meters from ground zero. At 900 meters, the radiation level decreased to 0.25 R/h.

Safety Standards and Procedures

The Atomic Energy Commission established safety criteria to minimize the exposure of participants to ionizing radiation, while allowing them to accomplish their missions. DOD participants at RANGER were restricted to a gamma exposure limit of 3.0 roentgens per 13-week period. Sampling pilots from the Air Weather Service were authorized to receive up to 3.9 roentgens because the special nature of their mission required them to penetrate the clouds resulting from the shots.

The Test Group was responsible for the radiological safety of all RANGER participants, and its Radiological Safety Section was responsible for implementing the radiological safety procedures. This section consisted of personnel from the AEC, the Los Alamos Scientific Laboratory, and the Army Corps of Engineers. Personnel from Headquarters, Air Force, implemented radiological safety procedures for Air Force participants. The general procedures followed by both groups were similar:

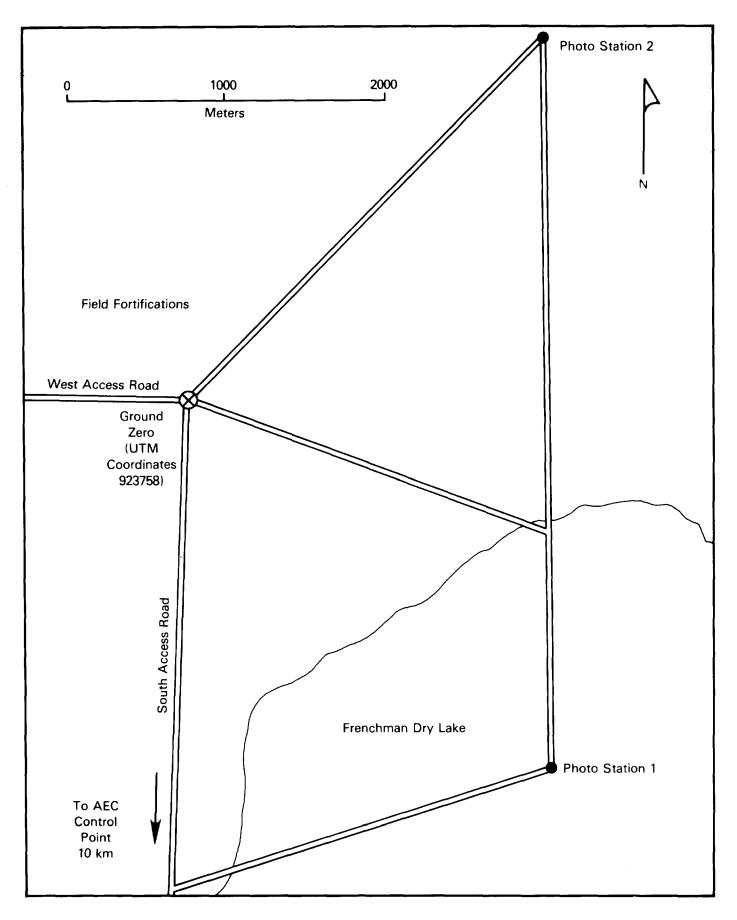
- Personnel dosimetry -- issuing and developing film badges for participants and evaluating gamma radiation exposures recorded on film badges
- Use of protective equipment -- providing clothing, respirators, and other protective equipment
- Monitoring -- performing radiological surveys and controlling access to radiation areas
- Decontamination -- detecting and removing contamination on personnel and equipment.

Radiation Exposures at RANGER

As of February 1982, the military services had identified 262 participants by name for Operation RANGER. Film badge data are available for 63 of these participants, as shown in the table, "Summary of Dosimetry for Operation RANGER." These data indicate that three individuals received exposures greater than the 3.0 roentgen limit.

Shot	ABLE	BAKER	EASY	BAKER-2	FOX
Sponsor	LASL	LASL	LASL	LASL	LASL
Planned Date	27 January	28 January	1 February	2 February	5 February
Actual Date	27 January	28 January	1 February	2 February	6 February
Local Time	0545	0552	0547	0549	0547
NPG Location	Frenchman Flat				
Туре	Airdrop	Airdrop	Airdrop	Airdrop	Airdrop
Height of Burst (Feet)	1,060	1,080	1,080	1,100	1,435
Yield (Kilotons)	1	8	1	8	22

SUMMARY OF OPERATION RANGER EVENTS (1951)



FRENCHMAN FLAT, NPG, SHOWING GROUND ZERO AND OPERATIONS AREA FOR OPERATION RANGER

	0.758	6	-	2	6	86	13	63	262	TOTAL
										Affiliates
2.7	0.618	ω	0	0	6	27	9	42	42	Scientific Personnel,
0.2	0.062	2	0	0	0		ω	4	202	Air Force
0.8	0.820	ð	0	0	0		0			Marine Corps
5.3	4.265	0		_	0	0	0	2	ω	Navy
3.4	0.871	1	0	1	3	6	_	14	14	Army
Exposure (Roentgens)	Exposure (Roentgens)	Zero Gamma Exposure*	5.0+	3.0-5.0	1.0-3.0	.1-1.0	<u>^</u>	by Name and by Film Badge	Identified by Name	Service
Maximum Gamma	Average Gamma	Number of Personnel with	_	Gamma Exposure (Roentgens)	xposure (F	Gamma E		Personnel Identified	Personnel	

SUMMARY OF DOSIMETRY FOR OPERATION RANGER AS OF FEBRUARY 1982

* The number of personnel in this column is also represented in the <.1 Gamma Exposure column.

•

PREFACE

Between 1945 and 1962, the United States Government, through the Manhattan Engineer District and its successor agency, the Atomic Energy Commission (AEC), conducted 235 atmospheric nuclear weapons tests at sites in the United States and in the Atlantic and Pacific Oceans. In all, an estimated 220,000 Department of Defense (DOD) participants, both military and civilian, were present at the tests. Of these, approximately 90,000 were present at the atmospheric nuclear weapons tests conducted at the Nevada Proving Ground* (NPG), northwest of Las Vegas, Nevada.

In 1977, 15 years after the last above-ground nuclear weapons test, the Center for Disease Control⁺ noted a possible leukemia cluster among a small group of soldiers present at Shot SMOKY, one test of Operation PLUMBBOB, the series of atmospheric nuclear weapons tests conducted in 1957. Since that initial report by the Center for Disease Control, the Veterans Administration has received a number of claims for medical benefits from former military personnel who believe their health may have been affected by their participation in the weapons testing program.

In late 1977, the DOD began a study to provide data to both the Center for Disease Control and the Veterans Administration on potential exposures to ionizing radiation among the military and civilian personnel who participated in the atmospheric tests. The DOD organized an effort to:

• Identify DOD personnel who had taken part in the atmospheric nuclear weapons tests

*Renamed the Nevada Test Site in 1955.

⁺The Center for Disease Control is an agency of the U.S. Department of Health and Human Services (formerly the U.S. Department of Health, Education, and Welfare).

• Determine the extent of the participants' exposure to ionizing radiation • Provide public disclosure of information concerning participation by DOD personnel in the atmospheric nuclear weapons tests.

METHODS AND SOURCES USED TO PREPARE THIS VOLUME

This report is based on the military and technical documents associated with the Operation RANGER atmospheric nuclear weapons tests. Many of the documents pertaining specifically to DOD involvement in Operation RANGER, the first series of atmospheric nuclear weapons tests conducted at the NPG, were found in the Defense Nuclear Agency Technical Library, the Air Force Weapons Laboratory Technical Library, and the Modern Military Branch of the National Archives.

In many cases, the surviving historical documentation of RANGER activities addresses test specifications and technical information rather than personnel data. Moreover, the documents sometimes reveal inconsistencies in facts, such as the number of DOD participants in a certain experiment at a given shot or their locations and assignments at a given time. These discrepancies usually occur between two or more documents but occasionally appear within the same document. Efforts have been made to resolve the inconsistencies wherever possible, or otherwise to bring them to the attention of the reader.

For the experiments discussed in this volume, the only available document describing personnel activities is the sixvolume report on Operation RANGER, published by the Los Alamos Scientific Laboratory (LASL). This source, an after-action document, summarizes the experiments performed during the RANGER Series, but does not always supply shot-specific information.

All yield information presented in this volume is taken from the Department of Energy, <u>Announced United States Nuclear Tests</u>, <u>July 1945 through 1979</u> (NVO-209). Other data on the tests, concerning fallout patterns, meteorological conditions, and cloud dimensions, are taken from DASA 1251-1, <u>Compilation of</u> <u>Local Fallout Data from Test Detonations 1945-1962</u>, Volume 1, except in instances where more specific information is available elsewhere.

ORGANIZATION AND CONTENT OF THIS VOLUME

The following ten chapters discuss DOD participation in Operation RANGER. Chapter 1 provides background information on the operation, including summaries of the five nuclear events in the series and the activities of DOD participants. Chapter 2 details the test organization and responsibilities of the various groups with DOD participants. Chapter 3 describes the RANGER scientific experiments and support activities involving DOD personnel and coordinated by the AEC organization and LASL. Chapter 4 discusses the radiological criteria and procedures in effect during Operation RANGER for each of the DOD groups with significant participation. Chapter 5 presents information on the results of the radiation protection program, including an analysis of film badge readings for DOD personnel. Chapters 6 through 10 address each of the five RANGER shots in turn. Each chapter describes the specific setting and characteristics of the detonation, details DOD personnel activities in the scientific experiments conducted at the shot, and discusses the radiation protection procedures used to minimize exposure to ionizing radiation.

The information in this report is supplemented by the <u>Reference Manual: Background Materials for the CONUS Volumes</u>. The manual summarizes information on radiation physics, radiation health concepts, exposure criteria, and measurement techniques. It also lists acronyms and a glossary of terms used in the DOD reports addressing test events in the continental United States.

TABLE OF CONTENTS

CHA	APTER	PAGE	3
	FACT	SHEET	
	PREFA	ACE	
	LIST	OF ILLUSTRATIONS	
	LIST	OF TABLES	
	LIST	OF ABBREVIATIONS AND ACRONYMS	
1	INTRO	DUCTION	
		Historical Background and the Establishment of Operation RANGER	
	1.2	Selection and Description of the Nevada Proving Ground	
	1.3	Summary of Operation RANGER Events	
		Operation RANGER	
2		IONS OF THE ADMINISTRATIVE ORGANIZATION DURING TION RANGER	
	2.2	The Atomic Energy Commission and the Department of Defense	
		2.3.1Executive Office332.3.2Operations Planning Office332.3.3Administrative Services Group352.3.4Security Group352.3.5Test Group362.3.6Public Information Office402.3.7Communications Group40	
	2.4	Principal RANGER Contractors 40	
3		TMENT OF DEFENSE PARTICIPATION IN TEST OPERATIONS G OPERATION RANGER	
		Scientific Tests Section Activities 43 Air Support Activities	
		3.2.1Delivery of the Nuclear Devices.513.2.2Cloud Sampling55	

TABLE OF CONTENTS (Continued)

CH	APTER		PAGE
		 3.2.3 Cloud Tracking	57 57 59 60
	3.3	Land Support Activities	61
		3.3.1 Air Weather Service	$\begin{array}{c} 62 \\ 64 \end{array}$
	3.4	Observers	64
4	RADIA	ATION PROTECTION AT OPERATION RANGER	65
	4.1	Radiation Protection for DOD Participants	65
		4.1.1 Organization	66
		Personnel Dosimetry	68 70 71
5		METRY FOR DEPARTMENT OF DEFENSE PERSONNEL PERATION RANGER	74
	5.1 5.2 5.3	Participation Data	74 75 76
	Shot	ABLE Synopsis	81
6	SHOT	ABLE	82
	6.1 6.2	Department of Defense Participation in Scientific Tests Section Activities at Shot ABLE Department of Defense Participation in Air Support	83
		Section Activities at Shot ABLE	87
		6.2.1Delivery6.2.2Cloud Sampling6.2.3Cloud Tracking6.2.4Aerial Surveys6.2.5Courier Service	88 90 90 91 91
	6.3	Radiation Protection at Shot ABLE	92

TABLE OF CONTENTS (Concluded)

CH	APTER		PAGE
	Shot	BAKER Synopsis	96
7	SHOT	BAKER	97
	7.1 7.2	Department of Defense Participation in Scientific Tests Section Activities at Shot BAKER Department of Defense Participation in Air Support Section Activities at Shot BAKER	98 101
		7.2.1Delivery7.2.2Cloud Sampling7.2.3Cloud Tracking7.2.4Aerial Surveys7.2.5Courier Service	102 104 105 105 106
	7.3	Radiation Protection at Shot BAKER	107
	Shot	EASY Synopsis	110
8	SHOT	EASY	111
	8.1 8.2	Department of Defense Participation in Scientific Tests Section Activities at Shot EASY Department of Defense Participation in Air Support Section Activities at Shot EASY	112 115
		8.2.1Delivery <td< td=""><td>116 118 119 119 120</td></td<>	116 118 119 119 120
	8.3	Radiation Protection at Shot EASY	121
	Shot	BAKER-2 Synopsis	124
9	SHOT	BAKER-2	125
	9.1 9.2	Department of Defense Participation in Scientific Tests Section Activities at Shot BAKER-2 Department of Defense Participation in Air Support Section Activities at Shot BAKER-2	126 130
		9.2.1Delivery9.2.2Cloud Sampling9.2.3Cloud Tracking9.2.4Aerial Surveys9.2.5Courier Service	132 132 133 133 134

TABLE OF CONTENTS (Concluded)

CHA	PTER		PAGE
	9.3	Radiation Protection at Shot BAKER-2	135
	Shot	FOX Synopsis	139
10	SHOT	FOX	140
		Department of Defense Participation in Scientific Tests Section Activities at Shot FOX Department of Defense Participation in Air Support Section Activities at Shot FOX	141 145
		10.2.1 Delivery10.2.2 Cloud Sampling10.2.3 Cloud Tracking10.2.4 Aerial Surveys10.2.5 Courier Service	$146 \\ 148 \\ 148 \\ 149 \\ 149 \\ 149$
	10.3	Radiation Protection at Shot FOX	150
	REFE	RENCES	155
FIC	GURE		PAGE
1-		EC Handbill Announcing the Beginning of the RANGER	20
1-	-2 L	ocation of the Nevada Proving Ground	23
1-		renchman Flat, NPG, Showing Ground Zero and perations Area for Operation RANGER	24
2-	-	ANGER Test Organization Structure within the ederal Government	31
2-	-2 R	ANGER Test Organization	34
3-		light Path of Drop Aircraft and SAC Documentary	54
4-	-1 R	adiological Safety Section Organization	67
6-	-1 F	ield Fortifications at Shot ABLE	84

LIST OF ILLUSTRATIONS (Concluded)

11

FIGUR	E	PAGE
6-2	Reconstructed Isointensity Map of ABLE, One Hour after Detonation	94
7-1	Field Fortifications at Shot BAKER	99
7-2	Reconstructed Isointensity Map of BAKER, One Hour after Detonation	108
8-1	Field Fortifications at Shot EASY	113
8-2	Reconstructed Isointensity Map of EASY, One Hour after Detonation	122
9-1	Field Fortifications at Shot BAKER-2	127
9-2	Reconstructed Isointensity Map of BAKER-2, One Hour after Detonation	136
10-1	Field Fortifications at Shot FOX	142
10-2	Reconstructed Isointensity Map of FOX, One Hour after Detonation	152

LIST OF TABLES

TABLE		PAGE
1-1	Summary of Operation RANGER Events (1951)	26
3-1	RANGER Scientific Experiments with DOD Participation	45
3-2	DOD Participation in RANGER Air Support Missions	52
5-1	Distribution of Gamma Radiation Exposures for Operation RANGER Participants by Affiliation	77
5-2	Distribution of Gamma Radiation Exposures for Army Personnel and Affiliates, Operation RANGER	77
5-3	Distribution of Gamma Radiation Exposures for Navy Personnel and Affiliates, Operation RANGER	78
5-4	Distribution of Gamma Radiation Exposures for Marine Personnel and Affiliates, Operation RANGER	78
5-5	Distribution of Gamma Radiation Exposures for Air Force Personnel and Affiliates, Operation RANGER	79

LIST OF TABLES (Concluded)

TABLE												PAGE
5-6	Scienti	fic	Per	csonnel,	Radiation Exp Contractors	, and	Affili					80
6-1	-				Activities,							89
7-1	-			• -	Activities,							103
8-1	Summary	of	Air	Support	Activities,	Shot	EASY.	•	•	•	• .	117
9-1	Summary	of	Air	Support	Activities,	Shot	BAKER-	-2	•	•	•	131
10-1	Summary	of	Air	Support	Activities,	Shot	FOX .	•	•	•	•	147

LIST OF ABBREVIATIONS AND ACRONYMS

-

11

The following abbreviations and acronyms are used in this volume:

AEC AEDS AFB	Atomic Energy Commission Atomic Energy Detection System Air Force Base
AFSWP	Armed Forces Special Weapons Project
AWS	Air Weather Service
CONUS	Continental United States
DMA	Division of Military Application
DOD	Department of Defense
EG&G	Edgerton, Germeshausen, and Grier, Inc.
LASL	Los Alamos Scientific Laboratory
MLC	Military Liaison Committee
NPG	Nevada Proving Ground
psi	Pounds per square inch
R/h	Roentgens per hour
REECo	Reynolds Electrical and Engineering Company
SAC	Strategic Air Command
SFOO	Santa Fe Operations Office
SWC	Special Weapons Command
USAF	United States Air Force
UTM	Universal Transverse Mercator
VLR	Very Long Range

CHAPTER 1

INTRODUCTION

Operation RANGER, the first series of atmospheric nuclear weapons tests conducted within the continental United States, consisted of five nuclear tests. RANGER also included one non-nuclear high-explosive test conducted two days before the first nuclear detonation. The series lasted from 25 January through 6 February 1951 and involved about 360 Department of Defense participants in air and land support activities, scientific experiments, and observer activities. The primary objective of the operation was to provide sufficient data to determine satisfactory design criteria for nuclear devices scheduled to be detonated at Operation GREENHOUSE, conducted at the Pacific Proving Ground from 7 April through 24 May 1951.

This volume summarizes information on organizations, procedures, and activities of DOD personnel at Operation RANGER and provides specific information for each shot. It also shows the relationship of the series to earlier and later atmospheric testing operations in the Atlantic and Pacific Oceans and at the Nevada Proving Ground. This chapter introduces Operation RANGER with a description of the:

- Historical background and establishment of Operation RANGER
- Selection and description of the Nevada Proving Ground
- Five nuclear events
- DOD participation at the test series.

1.1 HISTORICAL BACKGROUND AND THE ESTABLISHMENT OF OPERATION RANGER

11

Following World War II, the United States launched an extensive nuclear weapons testing program in an effort to expand its nuclear arsenal and to maintain superiority over the Soviet Union. During 1946 and 1948, the United States conducted two testing programs in the Pacific, Operations CROSSROADS and SANDSTONE, respectively. In 1949, the Soviet Union exploded its first nuclear device, well ahead of American expectations (35).*

In November 1950, the Los Alamos Scientific Laboratory discovered that insufficient data were available to determine satisfactory design criteria for nuclear devices to be tested in Operation GREENHOUSE, a series of AEC nuclear tests scheduled for the Pacific Proving Ground from 7 April through 24 May 1951. The LASL scientists believed that variations in the compression of the critical material could affect the yields of the GREENHOUSE devices. To confirm this hypothesis, LASL held conferences on 6 and 11 December 1950 and concluded that a series of small nuclear tests should be conducted to improve the GREENHOUSE design criteria. On 22 December 1950, LASL requested approval for a continental series from the AEC Division of Military Application DMA approved the request and asked for Presidential (DMA). approval to expend the fissionable material required for the series. The White House responded affirmatively on 11 January 1951, formally creating Operation RANGER. The decision to conduct RANGER accelerated the establishment of the Nevada Proving Ground (11; 12).

The same day that Operation RANGER was approved by the President, the AEC distributed its only announcements of the coming tests. Handbills were circulated in the area of the NPG,

^{*}All sources cited in the text are listed alphabetically and numbered in the Reference List at the end of this volume.

stating that from 11 January 1951 the Government would be conducting nuclear tests at the Las Vegas Bombing and Gunnery Range in Nevada. Figure 1-1 shows this handbill.

1.2 SELECTION AND DESCRIPTION OF THE NEVADA PROVING GROUND

Since the detonation of TRINITY at Alamogordo, New Mexico, on 16 July 1945, no nuclear device had been tested in the continental United States (CONUS). The AEC had considered establishing a continental test site in 1948 after SANDSTONE, as a means of reducing construction and logistics costs, but rejected that idea after obtaining the results of an Armed Forces Special Weapons Project (AFSWP) report. This report, "Project Nutmeg," concluded that the physical problems and domestic political concerns were too complicated to warrant the creation of a CONUS test site. It advised continued use of the Pacific Proving Ground but suggested the establishment of a continental test site in an emergency (12).

When the Korean War began in the summer of 1950, however, the AEC doubted that the Pacific Proving Ground could be used for nuclear weapons testing because of the possibility of the Korean War expanding throughout the Far East, thus endangering the Pacific shipping lanes. On 13 July 1950, the AEC Chairman wrote the Chairman of the Military Liaison Committee that the possibility of a national emergency required a joint effort by the AEC and DOD to find a continental test site. The DOD agreed, and the search began for a test site, using the AFSWP "Project Nutmeg" report as an aid in the selection process (12; 26).

The AEC and DOD surveyed six sites within the continental United States before choosing the Frenchman Flat area of the Las



January 11, 1951

From this day forward the U.S. Atomic Energy Commission has been authorized to use part of the Las Vegas Bombing and Gunnery Range for test work necessary to the atomic weapons development program.

Test activities will include experimental nuclear detonations for the development of atomic bombs – so-called "A-Bombs" – carried out under controlled conditions.

Tests will be conducted on a routine basis for an indefinite period.

NO PUBLIC ANNOUNCEMENT OF THE TIME OF ANY TEST WILL BE MADE

Unauthorized persons who pass inside the limits of the Las Vegas Bambing and Gunnery Range may be subject to injury from or as a result of the AEC test activities.

Health and safety authorities have determined that no danger from or as a result of AEC test activities may be expected outside the limits of the Las Vegas Bombing and Gunnery Range. All necessary precautions, including radiological surveys and patrolling of the surrounding territory, will be undertaken to insure that safety conditions are maintained.

Full security restrictions of the Atomic Energy Act will apply to the work in this area.

RALPH P. JOHNSON, Project Manager Las Vegas Project Office U. S. Atomic Energy Commission

Figure 1-1: AEC HANDBILL ANNOUNCING THE BEGINNING OF THE RANGER TESTS

Vegas Bombing and Gunnery Range.* The Government picked this site because it best suited AEC criteria for favorable meteorological conditions, distance from populated areas, and proximity to operational facilities. When the necessity for RANGER became apparent in November 1950, the AEC met with the Air Force to obtain testing rights in the Las Vegas Bombing and Gunnery Range. On 21 December 1950, the AEC and the Air Force signed an agreement that (12):

- Surrendered to the AEC as a permanent test site the Air Force lease on a rectangular area of the Las Vegas Bombing and Gunnery Range measuring 19 by 48 kilometers⁺
- Allowed the AEC to use Indian Springs Air Force Base (AFB) facilities to support the test site
- Provided the AEC with operational facilities at Indian Springs and Nellis Air Force Bases for the duration of Operation RANGER.

On 1 January 1951, the AEC Santa Fe Operations Office awarded the Reynolds Electrical and Engineering Company (REECo) a contract to begin construction of facilities at the test site. The construction of the test site was code named Project Mercury. The test site itself was initially named Site Mercury, which in turn evolved into the NPG and later the Nevada Test Site (12).

When RANGER began on 25 January 1951, the AEC had Air Force approval to increase the NPG from 19 by 48 kilometers to 23 by 64 kilometers (12). This enlarged the NPG to 1,472 square kilometers, all of which was located in Nye County, Nevada, 100 kilometers northwest of Las Vegas. Except for its southern boundary, the

^{*}Later renamed the Nellis Air Force Range.

⁺Throughout this report, surface distances are given in metric units. The metric conversion factors include: 1 meter = 3.28 feet; 1 meter = 1.09 yards; and 1 kilometer = 0.62 miles.

NPG was completely surrounded by the Las Vegas Bombing and Gunnery Range. Figure 1-2 shows the NPG as it existed in 1951. 11

The NPG was divided into two geographical areas: Yucca Flat and Frenchman Flat. Yucca Flat, located in the north-central part of the NPG, is a 320-square-kilometer desert valley surrounded by mountains. This area was the location of many nuclear detonations after Operation RANGER. Frenchman Flat, which includes a 15-square-kilometer dry lake, is located in the southeastern part of the NPG. All five RANGER detonations were conducted in this area at the same ground zero. Ground zero was at UTM coordinates 923758,* northwest of Frenchman Lake. Figure 1-3 shows the RANGER test area (12; 34).

The RANGER Control Point, which served as AEC operational headquarters, was 13 kilometers south of ground zero. It was a hastily constructed building that included a control room, administrative office, first-aid station, and shower for personnel decontamination (12; 34).

Two photography stations were located near ground zero. One station was 3.2 kilometers to the southeast on the dry lake. The lake bed also served as the Frenchman Flat landing strip because of its smooth, hard surface. The other station was 3.2 kilometers northeast of ground zero (12; 34).

Extending from ground zero to the west was the West Access Road, north of which lay the field fortifications area, used extensively in scientific experiments. The South Access Road

^{*}Universal Transverse Mercator (UTM) coordinates are used in this report. The first three digits refer to a point on an east-west axis, and the second three digits refer to a point on a northsouth axis. The point so designated is the southwest corner of an area 100 meters square.

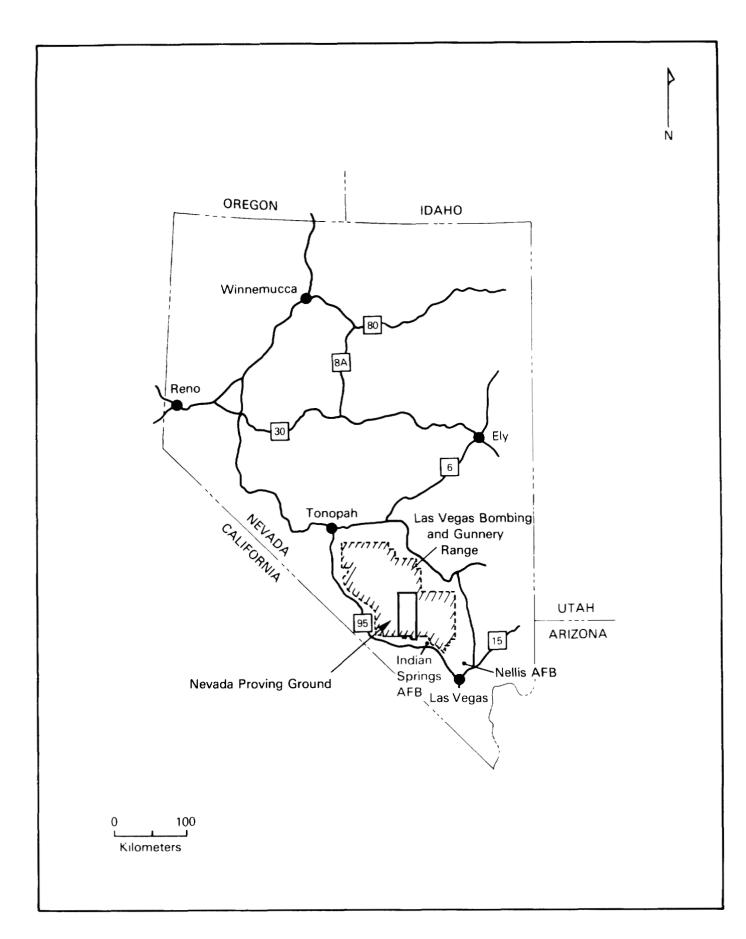


Figure 1-2: LOCATION OF THE NEVADA PROVING GROUND

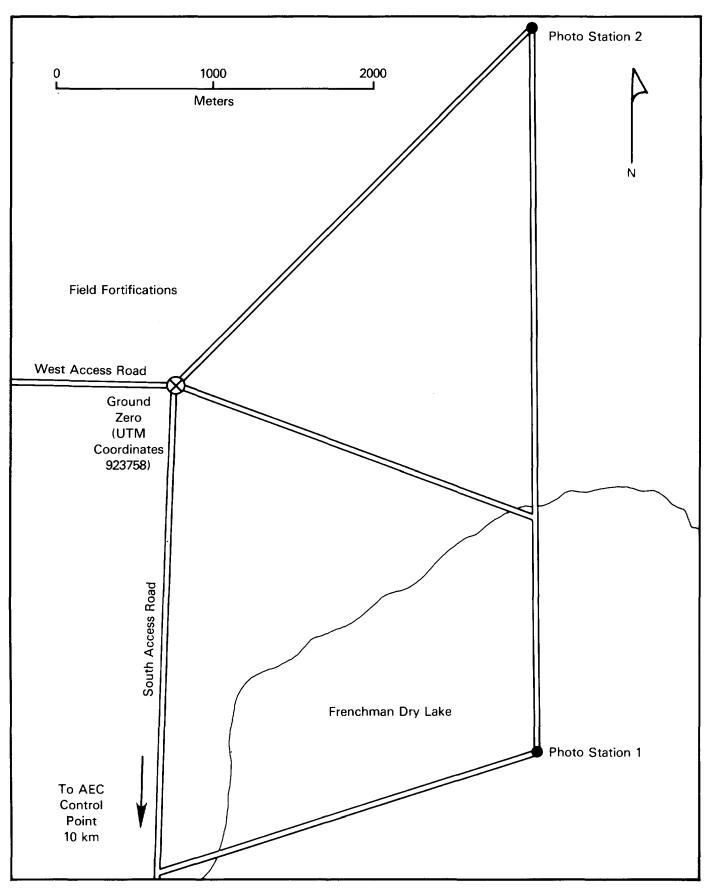


Figure 1-3: FRENCHMAN FLAT, NPG, SHOWING GROUND ZERO AND OPERATIONS AREA FOR OPERATION RANGER

began at ground zero and headed directly south to the AEC Control Point, where it then curved through the mountains toward the southern boundary of the NPG. The AEC generator shack was 3.2 kilometers due south of ground zero on the South Access Road (12; 34).

The main AEC headquarters were at Nellis AFB, located near Las Vegas, 100 kilometers southeast of the NPG. Because facilities at the NPG were limited, the AEC also used Indian Springs AFB, 40 kilometers by road southeast of the NPG, for food services and housing of test personnel, for storing materials and equipment, and for maintaining vehicles.

1.3 SUMMARY OF OPERATION RANGER EVENTS

The five nuclear detonations of Operation RANGER, detailed in table 1-1, included two shots with a yield of one kiloton each (ABLE and EASY), two shots of eight kilotons each (BAKER and BAKER-2), and one shot of 22 kilotons (FOX) (15; 17; 27). These detonations were preceded by a non-nuclear high-explosive detonation, fired on 25 January 1951, to calibrate equipment for the upcoming nuclear tests. The five nuclear devices were detonated during the following 12 days, with the final device fired on 6 February 1951.

The RANGER shots were all airdropped over Frenchman Flat from a height of 19,700 feet* above ground with the exception of Shot FOX, which was airdropped from a height of 29,700 feet above ground (27). Shot FOX was also the only shot not detonated on its planned day. Because of an oil leak in the drop aircraft, FOX was detonated on 6 February instead of 5 February (27).

^{*}In this report, vertical distances are given in feet. Most altitudes are measured from mean sea level; however, the height of the aircraft that dropped the nuclear device for each shot is measured from the ground.

Shot	ABLE	BAKER	EASY	BAKER-2	FOX
Sponsor	LASL	LASL	LASL	LASL	LASL
Planned Date	27 January	28 January	1 February	2 February	5 February
Actual Date	27 January	28 January 1 February 2 February		2 February	6 February
Local Time	0545	0552	0547	0549	0547
NPG Location	Frenchman Flat	Frenchman Flat	Frenchman Flat	Frenchman Flat	Frenchman Flat
UTM Coordinates	923758	923758	923758	923758	923758
Туре	Airdrop	Airdrop	Airdrop	Airdrop	Airdrop
Height of Burst (Feet)	1,060	1,080	1,080	1,100	1,435
Yield (Kilotons)	1	8	1	8	22

Table 1-1: SUMMARY OF OPERATION RANGER EVENTS (1951)

П

1.4 DEPARTMENT OF DEFENSE PARTICIPATION AT OPERATION RANGER

The Test Group, an AEC organization, planned, coordinated, and conducted the RANGER nuclear tests. Consisting of personnel from the AEC, LASL, Sandia Corporation, and DOD, the organization included representatives of the Office of Atomic Energy, the Air Weather Service, and the Special Weapons Command (SWC). Through its Scientific Tests Section, the Test Group conducted eight scientific experiments at the RANGER detonations. The Test Group Radiological Safety Section enforced criteria necessary to protect RANGER participants from the effects of ionizing radiation.

There were no troop exercises at RANGER. DOD personnel at the NPG during the shots participated primarily in the area of test assistance. DOD personnel fielded scientific experiments, and Air Force personnel provided air support for these activities. Ground participants generally placed data collection instruments around the intended ground zero before the scheduled detonation. They returned to recover the equipment after the detonation, when the radiological environment in the shot area would permit access.

The Special Weapons Command, from Kirtland AFB, New Mexico, provided air support to the RANGER manager and to various Test Group experiments. SWC support units included the 4925th Special Weapons Group and the 4901st Support Wing (Atomic), which operated out of Nellis AFB, Indian Springs AFB, and Kirtland AFB (2-4). The Strategic Air Command provided the Special Weapons Command with aircraft and crews for documentary photography, while the Air Weather Service and the Air Force Cambridge Research Laboratory provided Headquarters, USAF, with aircraft and crew.

Film badge data indicate that 22 military and civilian DOD employees participated in the Scientific Tests Section, the

 $\mathbf{27}$

Radiological Safety Section, and observer activities (16; 19; 28; 30). Fifteen of these were Army, four were Navy, and three were Air Force personnel.

The largest military contingent at Operation RANGER came from the Air Force. Between 202 and 335 Air Force personnel participated. The first figure is based on a review of Air Force reports, memoranda, and travel orders. The second figure has been compiled from Air Force documents and from an interview with a senior Air Force officer of the RANGER Air Support Section (14; 22-23; 32; 38).

CHAPTER 2

FUNCTIONS OF THE ADMINISTRATIVE ORGANIZATION DURING OPERATION RANGER

The Atomic Energy Commission was responsible for the activities conducted during Operation RANGER. The AEC organized these activities within a structure that, for the purpose of this report, is called the test organization. The primary functions of the test organization were to schedule and detonate the nuclear devices being tested and to evaluate the results of each detonation.

2.1 THE ATOMIC ENERGY COMMISSION AND THE DEPARTMENT OF DEFENSE

The AEC and the Department of Defense collaborated in the planning and support of Operation RANGER. The AEC, which exercised sole command of Operation RANGER, was responsible for the development of new nuclear weapons technology. The DOD incorporated the weapons into the military defense program and provided air support services that the AEC was not equipped to provide.

Congress established the AEC in 1946 with the passage of the first Atomic Energy Act. In addition to stipulating the purposes of the AEC, which included the exploration of atomic energy as well as nuclear weapons technology, the act provided for the President to appoint five commissioners and a general manager as the chief administrators of the AEC. This Commission was not part of a cabinet-level department, but instead was an independent agency of the executive branch of the Federal Government (1).

The Director of the Division of Military Application, who was by law a member of the Armed Forces, was responsible for

nuclear test operations (1). The Director delegated onsite authority for test preparations to the manager of the AEC Santa Fe Operations Office (SFOO). Later, the manager of SFOO also became the manager* of Operation RANGER (32). Figure 2-1 shows the lines of authority from the President through the AEC to the test organization. 11

The National Security Act of 1947 established DOD by consolidating the War Department, the Navy Department, and the new Department of the Air Force. The President appointed the Secretary of Defense who, in turn, relied on the Joint Chiefs of Staff to coordinate plans and operations for the armed services (36).

Policy making and planning between the AEC and DOD was the responsibility of the Military Liaison Committee (MLC), which was established by the Atomic Energy Act. The MLC, shown in figure 2-1, provided a forum for DOD consultation with AEC commissioners on the development, manufacture, use, and storage of bombs, the allocation of fissionable material for military research, and the control of information relating to the manufacture or employment of nuclear weapons. On an operational level, the DOD liaison with AEC was the responsibility of the Armed Forces Special Weapons Project. In 1947, AFSWP was organized as the principal agency for nuclear weaponry within the DOD. AFSWP had established its Field Command at Sandia Base, Albuquerque, New Mexico, to conduct DOD weapons effects projects. The AFSWP officer supervising DOD personnel working on weapons testing was under the control of AEC officials. Unlike later test series, a DOD officer did not exercise authority in the field over all DOD personnel within the test organization (1; 36).

AEC support services were obtained directly from the Air Force. The Special Weapons Command and Headquarters, USAF,

^{*}Officially called the Test Manager in subsequent series.

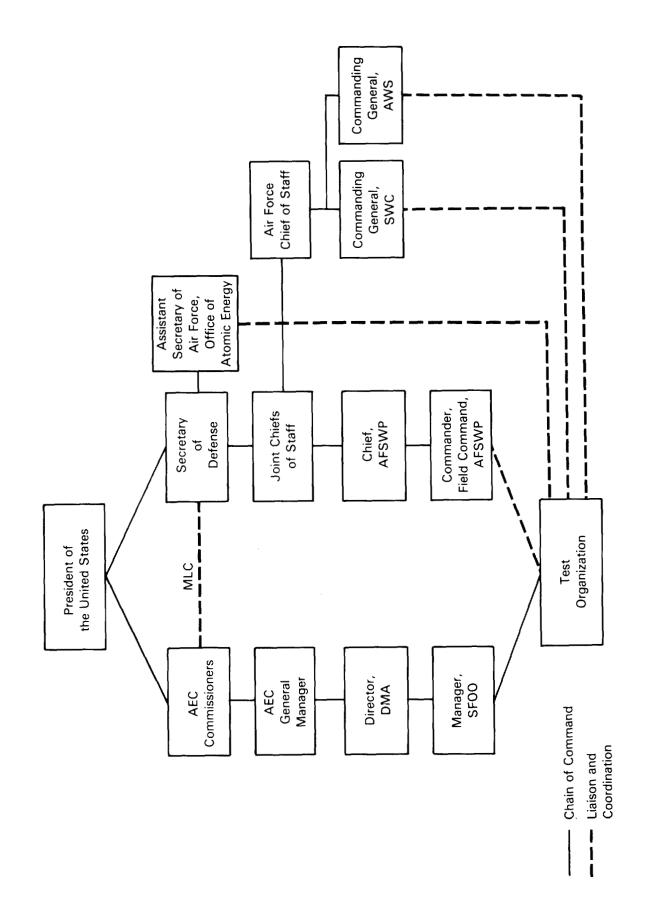


Figure 2-1: RANGER TEST ORGANIZATION STRUCTURE WITHIN THE FEDERAL GOVERNMENT

provided air support for Operation RANGER. The 2059th Weather Wing, a unit of the Air Weather Service, contributed meteorological services. Both the air and weather support personnel were under the authority of the AEC manager of Operation RANGER (29; 32). 11

2.2 THE MANAGER OF OPERATION RANGER

On 15 January 1951, the General Manager of the AEC appointed the manager of the Santa Fe Operations Office as AEC manager of Operation RANGER. The manager of Operation RANGER was to (32):

- Coordinate and use efficiently the resources of SFOO, the Los Alamos Scientific Laboratory, and the Sandia Corporation for the successful conduct of Operation RANGER
- Negotiate the details of military support for RANGER directly with AFSWP and other DOD agencies and coordinate requirements through the Division of Military Application
- Expend no more fissionable materials than were authorized by the President on 11 January 1951
- Authorize the detonation of the nuclear devices.

A consulting committee of scientists advised the manager of Operation RANGER on data collection and test activities. The manager also used SFOO staff members for Operation RANGER requirements and had the authority to use LASL for special requirements (32).

2.3 THE TEST ORGANIZATION FOR OPERATION RANGER

AEC and DOD officials planned the test organization for Operation RANGER in early January 1951. On 16 January 1951, the day after his appointment, the manager of RANGER established the

 $\mathbf{32}$

Operation RANGER test organization. On 17 January, he appointed chiefs to the test organization's seven divisions (32):

- Executive Office
- Operations Planning Office
- Administrative Services Group
- Security Group
- Test Group
- Public Information Office
- Communications Group.

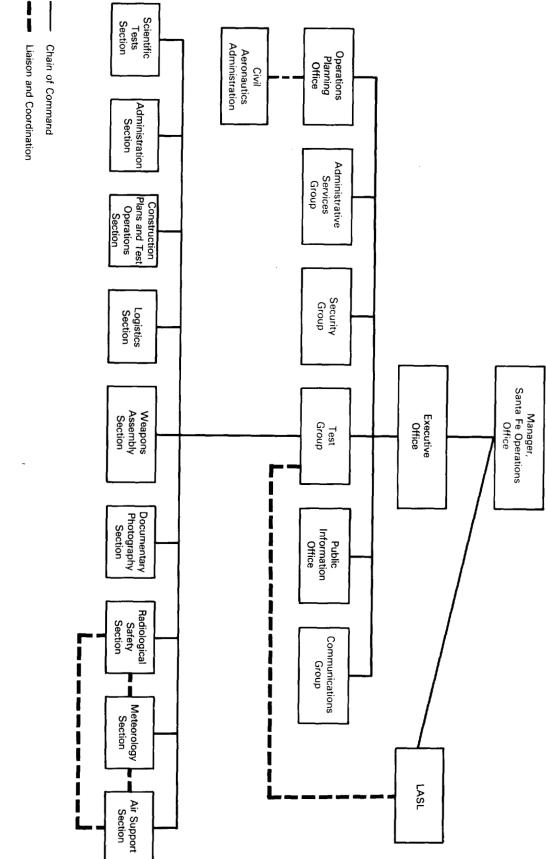
Figure 2-2 shows the structure of the test organization.

2.3.1 Executive Office

The SFOO Director of Personnel and Organization was appointed Executive Officer. Responsible for operations, the Executive Officer organized staffs for the test organization divisions and coordinated contractor, military, and technical support. He also informed the manager about test activities (32).

2.3.2 Operations Planning Office

The Operations Planning Officer assisted the Executive Officer in coordinating activities of test organization divisions, contractors, and support groups with operations of the armed services and SFOO (32). The Operations Planning Officer was also responsible for the test organization emergency evacuation plan. He accordingly arranged with the Army for the transfer of Company C, 82nd Reconnaissance Battalion, Second Armored Division, from Fort Hood, Texas, to Las Vegas, Nevada. This company, consisting of five officers and 150 enlisted men, had trucks standing by offsite to help evacuate any Nevada or Utah county in case AEC



П

Figure 2-2: RANGER TEST ORGANIZATION

radiological safety teams measured a radiation intensity high enough to endanger public health (32).

The Operations Planning Officer also maintained contact with the Civil Aeronautics Administration, Federal Airways Section in Salt Lake City, Utah. He advised the Civil Aeronautics Administration on rerouting commercial and private aircraft away from radioactive clouds outside the Nevada Proving Ground during detonation periods (32).*

2.3.3 Administrative Services Group

The Administrative Services Group maintained and administered the physical plant for the three primary locations of the test organization: the NPG, Indian Springs AFB, and Nellis AFB. Group personnel provided (32):

- Office services
- Food service and medical facilities
- Motor pools
- Maintenance of buildings, roads, housing, and operational facilities
- Supply services.

The Chief of the Administrative Services Group was responsible for overseeing the physical plant and supervising all contractor personnel working for the test organization (32).

2.3.4 Security Group

The responsibilities of the Security Group included (32):

• Installing and applying physical and personnel security control measures, including visitor control

^{*}The airspace of the NPG was already a restricted area.

• Providing security for classified materials and scientific data in storage and during shipment

ЕI

• Clearing press and radio releases.

The Security Group also operated the nine test organization security stations, set up roadblocks in conjunction with the Clark and Nye Counties sheriff's offices, and escorted civilian and military observers into the NPG (32).

2.3.5 Test Group

The Chief of the Test Group was a LASL scientist. His principal assistant was the Deputy Test Director. Under their supervision, the Test Group performed the following functions (32):

- Supervised all technical operations
- Prepared all nuclear devices and arranged their delivery to Kirtland AFB
- Ordered the airdrop of a nuclear device when authorized by the manager of Operation RANGER
- Coordinated cloud-tracking and -sampling missions with the Air Force
- Coordinated radiological safety activities
- Collected and interpreted meteorological information
- Advised the manager of Operation RANGER on meteorological and radiological safety information
- Advised the LASL Director on the technical results of each test so he could inform the manager of Operation RANGER of the next nuclear device to be detonated.

To accomplish these activities, the Chief of the Test Group and Deputy Test Director were assisted by the following sections of the Test Group (12; 32):

- Scientific Tests Section
- Administration Section

- Construction Plans and Test Operations Section
- Logistics Section
- Weapons Assembly Section
- Documentary Photography Section
- Radiological Safety Section
- Meteorology Section
- Air Support Section.

The <u>Scientific Tests Section</u> established and coordinated the scientific projects conducted during RANGER. The Technical Deputy headed this section, which consisted primarily of LASL personnel. An Army Participation Group directed by an Army Group Project Officer represented the Chief, AFSWP, in this section (12; 30; 32).

The <u>Administrative Section</u> provided administrative services for the Test Group concerning such matters as personnel, finances, security clearances, and visitor programs (12; 32).

The <u>Construction Plans and Test Operations Section</u> provided planning services to the Test Group for test structures, timing and firing circuits, and communications. The section also acted as a liaison between the SFOO Office of Engineering and Construction and the SFOO Office of Communications, both of which performed construction work for the test organization (12; 32).

The Logistics Section, staffed by LASL personnel, coordinated procurement and maintenance activities of the Test Group. It was headquartered at the Test Group warehouse at Indian Springs AFB (12; 32).

The <u>Weapons Assembly Section</u> operated from Sandia Base, where LASL personnel assembled the nuclear devices and Sandia Corporation employees prepared the devices for delivery (12; 32).

The <u>Documentary Photography Section</u> provided photographic services and was staffed by personnel from the LASL Graphic Arts Division (12; 32). 11

The <u>Radiological Safety Section</u>, staffed by LASL, SFOO, and DOD personnel, conducted all onsite and offsite radiological safety activities within a radius of 300 kilometers from ground zero (12; 32).

The <u>Meteorology Section</u> was staffed by Air Weather Service personnel. This section was commanded by an officer of the 2059th Air Weather Wing from Tinker AFB, Oklahoma, which supplied 33 of the 56 Air Force participants. Other personnel came from Air Force facilities throughout the country (29). Section headquarters were at the Nellis AFB weather station and housed the Weather Analysis Section. The Weather Analysis Section was administered by the Weather Officer, who was also the senior Air Weather Service official and Chief of the Meteorological Section. The Weather Analysis Section interpreted meteorological data and reported its findings to the Chief of the Test Group and Technical Deputy (29).

Meteorological data were collected by observation stations located at (29):

- Target command post, at the AEC Control Point, NPG
- Nellis AFB
- Indian Springs AFB, Nevada
- Beatty, Nevada
- Tonopah, Nevada
- Caliente, Nevada
- Cedar City, Utah.

Two Air Weather Service personnel, one from LASL and the other from Kirtland AFB, New Mexico, operated the target command post station. The roving observer stations at Caliente and Cedar City were nominally under the control of the Meteorological Section but were actually administered by the Test Group Radiological Safety Section (29).

The <u>Air Support Section</u>, which included a substantial number of DOD personnel, consisted mostly of personnel from SWC and Headquarters, USAF. The Assistant Deputy Chief of Staff for Operations (Atomic Energy), the Air Force official responsible for nuclear weaponry, went to the NPG to coordinate Air Force activities (33; 36). It is believed he was the de facto chief of the Air Support Section.

SWC was created on 1 December 1949 to provide air support to DOD, AEC, and Government contractors in nuclear testing programs. During RANGER, SWC was responsible for dropping the nuclear devices and providing aerial surveys and courier service. Under the command of an Air Force general, SWC was located at Kirtland AFB, New Mexico. A special AEC representative appointed by the Deputy Test Director maintained AEC liaison with SWC headquarters. This representative was responsible for all activities concerning the arming of the nuclear devices and delivery to SWC personnel at Kirtland AFB (18; 27).

The SWC units at Operation RANGER were the 4925th Special Weapons Group and the 4901st Support Wing (Atomic). The 4925th Special Weapons Group conducted the drop missions and provided direct support to LASL, particularly in the area of aerial radiological safety monitoring. The 4901st Support Wing (Atomic) provided the aircraft and crew for courier operations. The Strategic Air Command (SAC) supplied an aircraft and crew for documentary photography, under the operational control of SWC. Although the SWC air control center was at Nellis AFB, SWC activities were staged from Kirtland AFB, Indian Springs AFB, and the AEC Control Point (3-4).

Air Force personnel were responsible for cloud sampling, cloud tracking, and part of the aerial radiological safety monitoring. They were from the Strategic Air Command, the Air Training Command, and the Air Research and Development Command. The Air Weather Service and the Air Force Cambridge Research Laboratory provided the aircraft and crew for air support. The air control center was located at Nellis AFB, which was also used as a staging base (13; 25).

11

2.3.6 Public Information Office

The Public Information Officer conducted the press and public relations program for the test organization. This involved primarily the dissemination of news releases on the tests and reports on AEC policies (32).

2.3.7 Communications Group

The Communications Group maintained all communications systems and facilities. The communications center was located in the test organization headquarters at Nellis AFB. The Southern Nevada Telephone Company installed and maintained the telephone equipment, while the Pacific Telephone and Telegraph Company installed and maintained the test organization telex and cryptoteletype systems (32).

2.4 PRINCIPAL RANGER CONTRACTORS

In keeping with the policy set forth by the Atomic Energy Act of 1946, much of Operation RANGER was carried out by Government contractors (1). The Chief, Administrative Services Group, managed contractor personnel at RANGER. In operational matters, however, the contractors were directed by the chief of the appropriate section.

The principal contractors at Operation RANGER were (12; 32):

- The University of California
- Reynolds Electrical and Engineering Company
- Sandia Corporation
- Edgerton, Germeshausen, and Grier, Inc. (EG&G).

The University of California administered and staffed LASL, the main planner and implementor of RANGER. The manager of SFOO supervised the university's activities in its operation of LASL. REECo constructed and maintained the test facilities at the NPG and was under the direct supervision of the Chief, Administrative Services Group (32).

The Test Group employed the services of the Sandia Corporation and EG&G. The Sandia Corporation, a subsidiary of Western Electric, assembled some weapon systems components at Kirtland AFB and conducted some of the RANGER experiments at the NPG. EG&G's primary functions were to install and operate equipment for technical photography, obtain yield data, fabricate timing and firing equipment, and operate nuclear device timing equipment (32).

CHAPTER 3

11

DEPARTMENT OF DEFENSE PARTICIPATION IN TEST OPERATIONS DURING OPERATION RANGER

Department of Defense participation in Operation RANGER was minimal in comparison to later test series that involved thousands of DOD personnel. There was no Armed Forces Special Weapons Project test group at RANGER, although AFSWP representatives were present during the operation. The DOD role was not expanded until the following series, BUSTER-JANGLE, when the first Exercise Desert Rock military maneuvers were held. DOD participation at RANGER is estimated at 360 individuals, of which approximately 335 were from the Air Force. These Air Force personnel were primarily involved in air support activities associated with some of the scientific experiments.

DOD activities at RANGER may be categorized into four functions:

- Scientific tests
- Air support
- Land support
- Observation.

The Scientific Tests Section consisted primarily of scientists and technicians from the Los Alamos Scientific Laboratory. This section developed and conducted field experiments to gather scientific and weapons development data for the Atomic Energy Commission and the Department of Defense. Air support activities were the responsibility of the Special Weapons Command and Headquarters, USAF. These activities included delivering the nuclear devices, cloud sampling, cloud tracking, and piloting aerial survey aircraft. Land support consisted of weather forecasting and communications security, while observer activities involved witnessing a nuclear detonation (32).

 $\mathbf{42}$

3.1 SCIENTIFIC TESTS SECTION ACTIVITIES

DOD participation in the Scientific Tests Section involved at least 12 individuals. Five officers and one civilian employee worked for the Army Participation Group, an organization representing the Chief, AFSWP, within the Scientific Tests Section. The commanding officer of the Army Participation Group was a lieutenant colonel assigned to the Evans Signal Laboratory. Three Navy officers, two Army officers, and one Air Force officer participated in the Scientific Tests Section experiments not associated with the Army Participation Group (19; 28; 30; 34).

Most non-DOD members of the Scientific Tests Section were from LASL and the AEC Division of Biology and Medicine. The remaining non-DOD personnel came primarily from EG&G and the Sandia Corporation.

The Scientific Tests Section conducted 16 experiments* during RANGER. Eight of these experiments involved DOD participation:

- Radiochemical Results
- Fractionation of Cloud Particles by Shearing Winds
- Atmospheric Conditions and Their Effects on Atomic Clouds at the Nevada Test Site⁺

^{*}RANGER documents differ on the number of experiments conducted during the series. These discrepancies can be attributed to the interlocking and overlapping nature of the experiments. Two RANGER documents entitled "Program Reports" provide the most detailed account of these experiments (19; 30).

⁺Some RANGER documents, written after the conclusion of the series, refer to the test area as the Nevada Test Site. However, this report refers to the test area by its official name during RANGER, the Nevada Proving Ground.

 Protection Afforded by Field Fortifications against Gamma Radiation from an Air-burst Atomic Bomb

11

- Thermal Effects Program
- Thermal and Ionizing Radiation Measurements
- Analysis of Fireball Growth at RANGER
- Gamma Radiation Exposure as a Function of Distance (19; 30).

Table 3-1 lists the objectives and participating agencies for these experiments.

DOD participation in the first two experiments, conducted at all RANGER shots, consisted of collecting cloud samples for subsequent laboratory analysis. The Air Support Section supported these missions, discussed in section 3.2. The third experiment, conducted by the Air Weather Service, was an analysis of meteorological data performed after the completion of RANGER. Members of the Meteorological Section, who were also 2059th Air Weather Wing personnel, analyzed weather and cloud-tracking records collected during the RANGER shots. Their analysis showed that the development of clouds resulting from the detonations could be predicted with some certainty based on the weather conditions (30). This postshot analysis was conducted offsite, probably at Tinker AFB, Oklahoma, the home base of the 2059th Air Weather Wing.

Protection Afforded by Field Fortifications against Gamma Radiation from an Air-burst Atomic Bomb was conducted at all RANGER shots by the Army Chemical Center. The objective was to determine the protection afforded by foxholes against gamma radiation emitted by a nuclear airburst (30).

Before the first RANGER detonation, a contractor under the supervision of the Construction Plans and Test Operations Section constructed 14 fortifications. The nearest was at ground zero

Table 3-1: RANGER SCIENTIFIC EXPERIMENTS WITH DOD PARTICIPATION

Experiment	Objective	Shots	Participating Agencies	
Radiochemical Results	To analyze radioactive samples taken from clouds resulting from the detonations	All	LASL Headquarters, USAF AWS	
Fractionation of Cloud Particles by Shearing Winds	To analyze the effects of winds on the dispersal of clouds resulting from the detonations	All	LASL Headquarters, USAF AWS	
Atmospheric Conditions and Their Effects on Atomic Clouds at the Nevada Test Site	To analyze the effects of weather on the movement of clouds resulting from the detonations	All	AWS	
Protection Afforded by Field Fortifications Against Gamma Radiation from an Air-burst Atomic Bomb	To determine the protection afforded by foxholes against gamma radiation at the time of a nuclear device detonation	All	Army Chemical Center	
Thermal Effects Program	To obtain data on the thermal hazard of nuclear weapons to military equipment of various materials and finishes	All	Office of the Army Quartermaster General	
Thermal and lonizing Radiation Measurements	To collect data on the biological effects of gamma and thermal radiation from a nuclear detonation	ABLE, EASY, BAKER-2, FOX	Office of the Surgeon General (Army)	
Analysis of Fireball Growth at RANGER	To analyze the fireball growth and yield determination recorded by film data	All	LASL	
Gamma Radiation Exposure as a Function of Distance	To measure gamma radiation as a function of distance during and immediately following a nuclear detonation	All	All Sandia Corporation	

and the farthest 1,830 meters from ground zero (30). The fortifications were of three types: two-man foxholes, prone shelters, and a one-man foxhole. The ten two-man foxholes were 1.8 meters long, 0.6 meters wide, and 1.2 meters deep. The three prone shelters were 1.8 meters long, 0.6 meters wide, and 0.6 meters deep. The one-man foxhole was one meter long, 0.6 meters wide, and 1.2 meters deep (30). Because the soil in the fortification area was rocky and loosely packed, it was first decided to revet the foxholes completely with sandbags. However, it became evident that this effort would take too much time, so the foxholes were lined with plywood and the earth immediately surrounding the lining was wetted down and well-tamped. One foxhole 370 meters west of ground zero was revetted with sandbags (30).

The fortifications were not occupied during any of the RANGER shots. Film packets placed in the fortifications before each shot obtained data on the amount of gamma radiation within the positions. Four film badges were bound together in a packet and put into a plywood holder. Each film badge contained two strips of film. The plywood protected the film badges from thermal radiation and minimized the effects of neutron-induced radiation that might have been recorded had metal holders been used (30).

Each prone shelter had ten film packets, while each foxhole had 15. The packets were attached to the sides of the foxholes and to stakes in the bottom. The number of fortifications instrumented with film packets varied from shot to shot, as did the amount of time required to retrieve the packets. The foxhole nearest to ground zero was routinely excluded from instrumentation, since its proximity to the point of detonation would have produced a gamma exposure that exceeded the range of the film badges. One of the two foxholes 1,460 meters from ground zero also had no film packets because it was thought necessary to instrument only one (30). The foxhole 1,830 meters from ground

zero was instrumented only at FOX, the largest of the detonations. Two officers from the Army Chemical Center and one officer from the Army Corps of Engineers placed and retrieved the film packets (28; 30; 34).

The Thermal Effects Program was conducted at all RANGER shots, primarily by the Office of the Quartermaster General (Army). The program objective was to obtain data on the thermal hazard of nuclear weapons to military equipment of various materials and finishes (30). Before each shot, participants placed 48 panels, all supporting over 100 samples of textiles, plastics, and wood, in the shot area. For Shots EASY and BAKER-2, they also displayed four metal plaques, each with more than 100 samples of material. They positioned the panels and plaques in foxholes and on the ground 680 to 4,600 meters west of The panels and plaques belonged not only to the ground zero. Office of the Quartermaster General, but also to the Naval Material Laboratory, Brooklyn, New York; the Naval Radiological Defense Laboratory, San Francisco, California; and the National Bureau of Standards, Washington, D.C. An officer of the Army Quartermaster Corps from Camp Lee, Virginia, placed and retrieved the panels and plaques (28; 30; 34).

Thermal and Ionizing Radiation Measurements was conducted at Shots ABLE, EASY, BAKER-2, and FOX by the Office of the Surgeon General (Army). The objectives were to:

- Collect data on the degree of biological burns produced by nuclear thermal radiation and correlate these data with flashburn experiments
- Determine the intensity and quality of the initial gamma radiation from a nuclear detonation at distances where the combined effects of thermal and ionizing injury could have serious biological consequences
- Determine the time rate of delivery of thermal dosage from the nuclear bomb (30).

One civilian under contract to the Office of the Surgeon General (Army) conducted the first phase of the experiment by placing five plywood panels containing 14 different textile fabrics at distances of 2,740, 2,290, 1,830, 1,460, and 1,280 meters west of ground zero for Shot ABLE. Each fabric panel was displayed with a separate stake panel consisting of plywood backing and a front of heat-sensitive paper and two grades of white paper. The fabric panels were used as test panels, while stake panels were used as thermal radiation detectors. After the detonation, the civilian retrieved all panels (28; 30).

The same participant measured g amma radiation with 25-roentgen and 100-roentgen Victoreen bakelite thimble ion chambers enclosed in aluminum capsules and surrounded by various thicknesses of lead sheets. He placed 21 ion chambers in fox-holes and in the open for Shots EASY, BAKER-2, and FOX and retrieved the chambers after each shot (30).

At ABLE, BAKER-2, and FOX, this civilian used a turntable coated with heat-sensitive paper to determine the time rate of delivery of thermal radiation (30). He placed the turntable in the test area before the shot and retrieved it after the detonation.

Analysis of Fireball Growth was conducted by LASL at all RANGER shots. The objective was to analyze the fireball growth and yield determination by studying film from cameras at photography stations 3.2 kilometers southeast and northeast of ground zero. A special LASL group, consisting of three LASL civilian employees, one Army officer, one Navy officer, and one Air Force officer, retrieved film from the photography stations after each shot and returned the film to Los Alamos for analysis (19; 28).

Gamma Radiation Exposure as a Function of Distance was conducted at all RANGER shots by the Sandia Corporation. Its objective was to measure gamma radiation as a function of distance during and immediately following a nuclear detonation.

Forty-one film badges were placed at 90-meter intervals from ground zero along the West Access Road and the South Access Road. One film badge was positioned at ground zero. To measure neutron-induced activity, film badges were also placed in lead cylinders with ten-centimeter thick walls along the West Access Road 270, 550, 820, 1,100, and 1,370 meters from ground zero. To measure the fraction of initial gamma radiation reaching the film badges, the badges were placed in "mousetrap gadgets" (devices designed to shield the film badges from residual radiation) 460, 910, and 1,830 meters from ground zero along the West Access Road (30).

All film badges were recovered for Shots ABLE, BAKER, EASY, and BAKER-2. At Shot FOX, however, six film badges located within 180 meters of ground zero could not be recovered. At all shots, personnel began recovering film badges within one to two hours after the detonation and finished within five to six hours. Military participants involved in the placement and recovery of the film badges included one Navy officer from Field Command, AFSWP; one Navy officer from LASL; and one officer from the Army Corps of Engineers. Three civilian Sandia Corporation employees also participated in the experiment (28; 30; 34).

Specific details concerning personnel activities during this experiment have not been documented, but one report states that the Navy officer from Field Command, AFSWP, placed and retrieved film badges 370 and 730 meters from ground zero along the West Access Road (34).

3.2 AIR SUPPORT ACTIVITIES

Both the Special Weapons Command and Headquarters, USAF, played a major support role in Operation RANGER. SWC, based at Kirtland AFB, dropped the nuclear devices and directed aerial documentary photography, courier service, and part of the aerial surveying. The SWC activities were staged from four locations: Kirtland AFB, Indian Springs AFB, Nellis AFB, and the AEC Control Point. Headquarters, USAF, conducted cloud sampling, cloud tracking, and aerial survey missions. The Air Force was also involved in sampling activities for the Atomic Energy Detection System (AEDS), which monitored worldwide radioactivity from the RANGER devices (2-4; 13; 25; 32).

The principal SWC unit involved in the series was the 4925th Special Weapons Group. Its purpose was to execute drop missions and to provide direct support, particularly aerial surveying, to the Test Director. To support the 4925th Special Weapons Group, the 4901st Support Wing (Atomic) provided the aircraft and crews for courier service (2-4).

Headquarters, USAF, personnel were aided in their responsibilities by SAC, the Air Training Command, and the Air Research and Development Command. The Air Weather Service and the Air Force Cambridge Research Laboratory, in providing cloud-sampling and cloud-tracking services for Headquarters, USAF, supplied the aircraft and crews for air operations and ground and maintenance personnel for their respective aircraft (13; 25).

The air operations building was at Nellis AFB. Both SWC and Headquarters, USAF, maintained their air control centers there. Although administered separately, the two air control centers were both supervised by the Assistant Deputy Chief of Staff for Operations (Atomic Energy) from Headquarters, USAF (32-33).

According to an Air Force officer who participated at RANGER, 122 Air Force personnel were assigned to SWC activities during RANGER (38). Participants supervised by Headquarters, USAF, minus the offsite AEDS personnel, numbered 124 (38).

DOD participation in air support activities involved the following Air Force organizations (2-4; 13; 21; 25; 32):

- Headquarters, USAF
- Air Research and Development Command
- Air Training Command
- Strategic Air Command
- Air Force Security Service
- Air Weather Service
- Air Force Cambridge Research Laboratory
- 4901st Support Wing (Atomic) (SWC)
- 4925th Special Weapons Group (SWC)
- 374th Reconnaissance Squadron (Very Long Range) Weather
- 1009th Special Weapons Squadron.

Table 3-2 shows DOD participation in air support missions, indicating type of aircraft, unit of origin, and staging base.

3.2.1 Delivery of the Nuclear Devices

The drop aircraft for all five nuclear detonations was a B-50 operating out of Kirtland AFB with a crew of 11 from the 4925th Special Weapons Group and possibly a LASL scientist. After the nuclear device was assembled and transported to Kirtland AFB by representatives of the Sandia Corporation, SWC

MISSION	TYPE OF AIRCRAFT	NUMBER OF	F UNIT OF ORIGIN	STAGING BASE
Airdrop	B-50	1	4925th Special Weapons Group	Kirtland AFB
Photography	B-50	1	SAC	Kirtland AFB
Emergency	C-47	1	4925th Special Weapons Group	Kirtland AFB
Cloud Sampling	B-29	2	374th Recon Squadron (VLR) Weather	Nellis AFB
Cloud Tracking	B-29	1	374th Recon Squadron (VLR) Weather	Nellis AFB
	B-29	1	374th Recon Squadron (VLR) Weather	McClellan AFB
Aerial Surveying	H-13	1	4925th Special Weapons Group	AEC Control Point
	H-19	1	4925th Special Weapons Group	AEC Control Point
	C-47	1	Air Weather Service	Nellis AFB
	B-17	1	Air Force Cambridge Research Laboratory	Nellis AFB
Courier Service	B-25	3	4901st Support Wing (Atomic)	Indian Springs AFB
Atomic Energy Detection System	B-29	5	Air Weather Service	Barksdale AFB, Robins AFB
	B-29		Air Weather Service	Air Force bases in Alaska Guam, Japan, an Saudi Arabia

Table 3-2: DOD PARTICIPATION IN RANGER AIR SUPPORT MISSIONS

10

*Unknown

ground personnel loaded it, without the nuclear capsule, into the aircraft. LASL personnel delivered the nuclear capsule to SWC about 45 minutes before takeoff (4).

The departure of the B-50 was planned so that the aircraft would be in the vicinity of ground zero about two hours before the drop. The aircraft flew at an altitude of 14,000 feet from Kirtland AFB to Indian Springs AFB. Upon reaching Indian Springs AFB, the B-50 descended to 10,000 feet and proceeded north of ground zero, where the nuclear capsule was inserted. The aircraft then climbed to the bombing height* and made practice runs in a holding pattern. After approval was radioed to the drop aircraft, it began its bomb run and released the device. Its mission completed, the B-50 returned to Kirtland AFB (4).

The drop aircraft was accompanied on its mission by two aircraft from Kirtland AFB, a B-50 and a C-47. A SAC crew of 11 operated the B-50, equipped with photographic equipment. (While SWC had operational control, the Strategic Air Command provided the aircraft, crew, and ground and maintenance support personnel for aerial documentary photography.) The B-50 left Kirtland at approximately the same time as the drop aircraft for all shots except BAKER-2, when the SAC photography aircraft was grounded because of a fuel leak. The B-50 followed the drop aircraft at an altitude of 16,000 feet to the ground zero area. During the practice and bombing runs of the drop aircraft, the photography aircraft remained five to six kilometers behind and 2,000 feet above the drop aircraft to obtain a vantage point from which to photograph the dropping of the device. After completing its mission, the photography aircraft returned to Kirtland AFB. Figure 3-1 shows the flight path of the strike aircraft and the SAC photography aircraft in the vicinity of ground zero (4).

^{*}Bombing height was 19,700 feet above the ground for all shots except FOX, for which the bombing height was 29,700 feet above ground (12; 27).

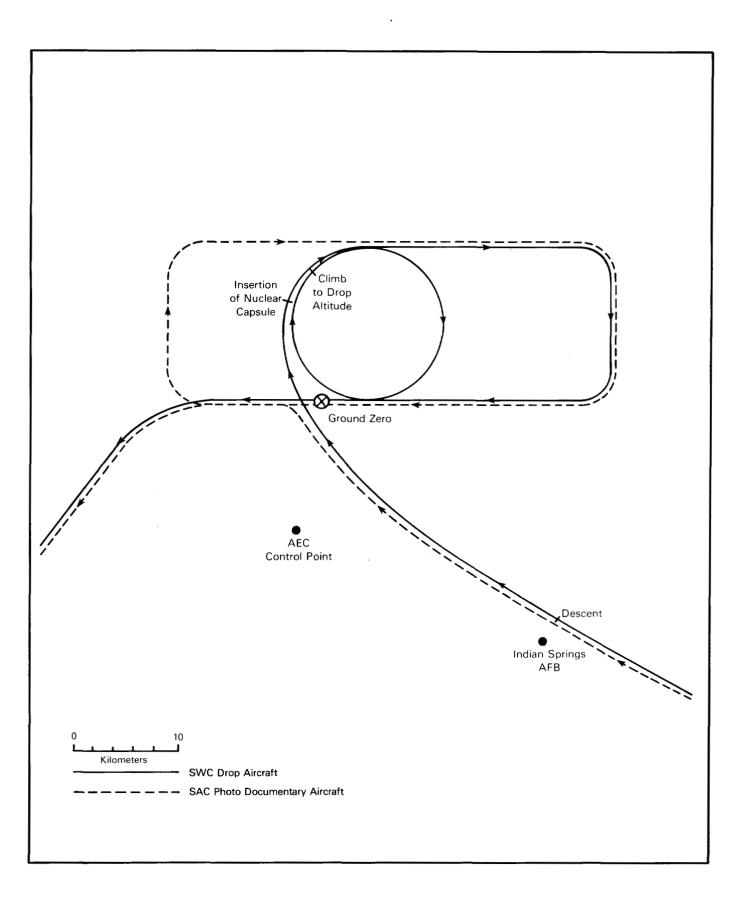


Figure 3-1: FLIGHT PATH OF DROP AIRCRAFT AND SAC DOCUMENTARY AIRCRAFT

Because of AEC concern for safety and security, a C-47 disaster assistance aircraft was available in case of emergency. The C-47 had a disaster team of ten and a crew of four from the 4925th Special Weapons Group. This aircraft left Kirtland AFB and followed the path of the drop aircraft at 12,000 feet to the vicinity of Las Vegas. It then descended to 10,000 feet and flew a holding pattern until the drop aircraft completed its mission over the NPG. The C-47 then returned to Kirtland AFB (4).

3.2.2 Cloud Sampling

An important objective of Operation RANGER was obtaining samples of fission products from nuclear detonations so that the yield and efficiency of the nuclear devices could be determined. The task of collecting samples of particulate and gaseous debris from the clouds formed by the detonations was the responsibility of Headquarters, USAF. The sampling missions gave the Air Force a chance to use manned sampling aircraft for the first time on a During the Pacific series before RANGER, LASL routine basis. collected cloud samples using drone aircraft. Since a drone operation could not be fielded to meet the RANGER test schedule, LASL reluctantly decided not to gather cloud samples for chemical Headquarters, USAF, however, concluded that manned analysis. cloud sampling was safe and feasible after studying the results of sampling experiences at Operation SANDSTONE in 1948 when manned aircraft accidentally penetrated the cloud. When LASL learned that the Air Force was conducting cloud sampling at RANGER, it asked for a share of the sampling filter papers. Headquarters, USAF, agreed (38). These filter papers provided LASL with information to complete two of the Scientific Tests Section experiments discussed in section 3.1: Radiochemical Results and Fractionation of Cloud Particles by Shearing Winds.

To collect samples, two B-29s, each with ten crewmen from the 374th Reconnaissance Squadron (Very Long Range) Weather, operated out of Nellis AFB (13; 21; 25). Each cloud sampler aircraft was equipped with two impact filter paper collectors, approximately 21 centimeters by 25 centimeters. These collectors were mounted in boxes, one on top of the fuselage behind the wing, and the other on the bottom of the fuselage forward of the tail skid (34).

As a safety precaution, the cloud-sampling aircrew was directed to depressurize their aircraft as it entered the nuclear cloud to prevent the intake of contaminated air. After depressurization, the aircrew was directed to breathe 100 percent oxygen and not to eat, drink, or smoke until after they exited from the aircraft. All personnel aboard the aircraft wore oxygen masks and regular flight gear. The radiological safety monitor, who was part of the crew, was in the front of the aircraft and was equipped with two ion chamber instruments, two Geiger-Mueller radiacs, and continuous recording ratemeters connected to the collecting filters (34; 38).

The sampler aircraft left Nellis AFB approximately three hours before shot-time to make and report weather observations in the test area to the Chief of the Test Group. After the detonation, the aircraft followed the cloud until enough time had elapsed to permit diffusion of the fission products which varied with the shot. Next, the aircraft flew through various parts of the cloud collecting samples. The aircraft then returned to Nellis AFB with the samples (13; 25). From Nellis AFB, the Air Force samples went to McClellan AFB to be analyzed by Tracerlab, a Government contractor. LASL's share of the samples was analyzed at Los Alamos (13; 25; 38).

3.2.3 Cloud Tracking

Cloud tracking at RANGER served two purposes: to plot the course of the clouds resulting from the detonations and to help the Civil Aeronautics Administration divert commercial aircraft from the cloud path. A B-29, with a crew of 11 from the 374th Reconnaissance Squadron (VLR) Weather, conducted the cloud tracking during Operation RANGER. The B-29, instrumented with scintillation counter equipment and radiac survey devices, left Nellis AFB about two hours before the detonation to be sure the aircraft was fully operational (38). The tracker aircraft was also equipped with filter paper holders that permitted filter papers to be changed periodically during the missions. These filter papers used for sampling were taken to McClellan AFB for analysis by Tracerlab (38). The aircraft flew in the proximity of the cloud but did not come into contact with the cloud. The crew tracked the cloud visually for four to six hours and then continued the tracking, using instruments (13; 25).

This phase of the tracking mission usually took 12 hours. Thereafter, the initial cloud-tracking aircraft, which by then had almost exhausted its fuel supply, was replaced by another B-29 from McClellan AFB with a crew of 11 from the same squadron. This aircraft tracked the cloud up to the specified 1,000-kilometer limit and then returned to McClellan AFB (13; 25).

3.2.4 Aerial Surveys

Following each nuclear event, several support aircraft made low-altitude radiological surveys of the terrain in and around the Nevada Proving Ground. These surveys helped determine when ground parties could safely enter the test area after the shot and helped assure the safety of personnel in the surrounding areas. Both SWC and Headquarters, USAF, provided aerial surveying support. SWC used two helicopters manned with crews from the 4925th Special Weapons Group. One H-5 helicopter,

stationed at Nellis AFB, was under the control of the Test Group Radiological Safety Section. This aircraft was not used during RANGER (4). $\left| \right|$

An H-13 helicopter with two crewmen and an H-19 helicopter with three crewmen were directed from the AEC Control Point. Approximately 40 to 50 minutes after the detonation, these two helicopters, with monitors aboard, flew to the ground zero area The monitors measured the intensity of to survey the area. radioactivity at the landing strip at Frenchman Flat and at the various scientific stations located around ground zero. After the area was opened for recovery operations, LASL and contractor personnel were transported by vehicle to the scientific stations, and the two B-25 courier aircraft from Indian Springs AFB landed at the Frenchman Flat airstrip. The H-13 helicopter then conducted aerial surveys for the Radiological Safety Section, while the H-19 helicopter delivered scientific data to the third courier aircraft waiting at Indian Springs AFB (4). The H-13helicopter also assisted in delivering scientific data to Indian Springs AFB.

Headquarters, USAF, directed an aerial survey of terrain outside the immediate area of ground zero, particularly areas outside the test site boundaries. To accomplish this, the Air Weather Service used a C-47 and a B-17. The Air Weather Service C-47 had a crew of six. The B-17 from the Air Force Cambridge Research Laboratory had nine crewmen (13; 25).

These two aircraft left Nellis AFB at shot-time and proceeded to their assigned areas approximately one hour after the detonation. For the first two shots, the aircraft flew survey patterns planned by the AEC. The aircraft flew down indicated roads at low altitudes and radioed monitoring information to ground surveying teams. Because this method was unproductive, the Air Force developed a grid pattern for the

remaining three shots. A grid was drawn to include a very large area downwind from ground zero. The aircraft then flew at low altitudes, monitoring the terrain and radioing the intensities of radioactivity to the Headquarters, USAF, Control Center at Nellis AFB, using the grid coordinates as a reference. A large map of Nevada, Utah, Arizona, and California, in the Control Center, was marked with grids and covered with acetate so that the radiation readings of the aerial survey aircraft could be posted by location with a grease pencil as they made their reports. The Chief of the Test Group used this display to track the pattern of the fallout. The surveying missions were usually completed within two to four hours, and the aircraft returned to Nellis AFB (13; 25; 38).

3.2.5 Courier Service

The purpose of the SWC courier service was to deliver cloud samples and experimental material from RANGER research projects to laboratory facilities. Three B-25 aircraft, operated by personnel from the 4901st Support Wing (Atomic), transported scientific data, samples, and instrumentation from the test site to Kirtland AFB. There, the data and materials were transferred to a commercial carrier, CARCO, for delivery to LASL. The three courier planes, each with five crewmen from the 4901st Air Support Wing (Atomic), operated from Indian Springs AFB. A LASL courier was also aboard each aircraft (2-4).

After the area immediately surrounding ground zero was opened for reentry, two of the B-25s left Indian Springs AFB for the landing strip at Frenchman Flat. There they picked up scientific samples and instrumentation from LASL personnel and took off for Kirtland AFB. The third B-25 remained at Indian Springs AFB until helicopters had brought the scientific material from the test site. After the cloud-sampling aircraft returned to Nellis AFB, the third B-25 left Indian Springs AFB and flew to

Nellis AFB to pick up the LASL cloud samples. It then flew to Kirtland AFB (2-4).

In case the CARCO aircraft was forced to abort its courier mission, SWC kept a C-45 standing by at Kirtland AFB, so that the delivery of scientific data and samples to LASL would not be interrupted. This standby aircraft was never used (2-4).

3.2.6 Atomic Energy Detection System Activities

To monitor atmospheric radioactivity in the United States and throughout the world, the Air Force maintained a network of ground filter stations and cloud sampler aircraft. The objectives of the AEDS were to (13; 25):

- Provide the Government with an indication of the atmospheric radioactivity over the continental United States
- Detect fallout from possible Soviet nuclear tests.

During Operation RANGER, the AEDS maintained a control center at the Headquarters, USAF, control center at Nellis AFB. Five Air Force officers from the 1009th Special Weapons Squadron probably manned the AEDS control center (28). The AEDS control center coordinated operations with its field units, including ground filter squadrons staffed by elements of the 1009th Special Weapons Squadron at Wright-Patterson AFB, Ohio; Tinker AFB, Oklahoma; Rapid City AFB, South Dakota; and Offutt AFB, Nebraska. The Air Weather Service provided five B-29 sampler aircraft with a crew of 12 each for special vector flights from Barksdale AFB, Louisiana, and Robins AFB, Georgia. Their mission was to analyze the path of the nuclear contamination in areas outside the continental United States. The AEDS also maintained ground filter stations and cloud sampler aircraft in Alaska, Japan, Guam, and Saudi Arabia (13; 25).

AEDS operations for the RANGER devices began soon after each detonation. Ground filter stations operated on a 24-hour basis and changed filter papers every six hours. Filters were then sent to Tracerlab for analysis. At the AEDS control center, personnel of the 1009th Special Weapons Squadron determined the probable location and altitude of the cloud as it drifted away from the Nevada Proving Ground. The 1009th Special Weapons Squadron liaison officers at Barksdale AFB and Robins AFB notified the Air Weather Service of these determinations (13; 25).

The Air Weather Service then dispatched the B-29 samplers to intercept the cloud. Upon return from each mission, the filter papers were sent to the 1009th Special Weapons Squadron Western Field Office at McClellan AFB for further laboratory analysis by Tracerlab (13).

Because of wind conditions at the time of detonation, the clouds from Shots ABLE and BAKER were expected to leave the continental United States and circle the globe. AEDS B-29 sampler aircraft, provided and manned by the Air Weather Service and operating from overseas bases, detected fission products over the Far East (13; 25; 38).

3.3 LAND SUPPORT ACTIVITIES

DOD participation in land support activities at Operation RANGER involved two functions: operations of the Air Weather Service as part of the Test Group Meteorological Section and the operations of Air Force personnel involved in communications security. Although the documentation is not specific on this point, it is believed that the Security Group supervised communications security (22-23).

3.3.1 Air Weather Service

In addition to supplying aircraft and crews for missions, the Air Weather Service also participated in other RANGER activities. The Test Group Meteorology Section, which provided the Chief of the Test Group with weather data necessary for scheduling the detonations, was staffed primarily by members of the 2059th Air Weather Wing from Tinker AFB, Oklahoma. Thirtythree of the 56 Air Weather Service personnel assigned to the Meteorology Section came from the 2059th Air Weather Wing. Twenty members of the Meteorology Section were from Air Force facilities throughout the United States (29): 11

Facility	Personnel
Lowry AFB, Colorado	2
Edwards AFB, California	6
Andrews AFB, Maryland	3
Castle AFB, California	1
Long Beach AFB, California	1
March AFB, California	1
Davis-Monthan AFB, Arizona	1
Nellis AFB, Nevada	3
Kirtland AFB, New Mexico	1
Air Weather Service Headquarters, Washington, D.C.	1

In addition, two Air Force weather specialists assigned to LASL and one assigned to the Dugway Proving Ground in Utah participated in the Meteorological Section.

Air Weather Service activities were divided between the Nellis AFB Weather Station, headquarters for the Meteorology

 $\mathbf{62}$

Section, and seven field stations. Forty-four of the 56 Air Weather Service personnel were at (29):

Facility	Personnel	
Nellis AFB Weather Station	19	
Beatty, Nevada, Observation Station	14	
Nellis AFB Observation Station	11	

The remaining 12 personnel were at the following stations (29):

Facility

Personnel

AEC Control Point Station	2
Observation Station, Tonopah, Nevada	3
Observation Station, Indian Springs AFB	3
Roving Observation Station, Caliente, Nevada	2
Roving Observation Station, Cedar City, Utah	2

The regular Nellis AFB Weather Station staff supported the Meteorology Section by assigning 24 individuals to work on forecasting for RANGER. Also, the 9th Weather Squadron from March AFB, California, supported the Meteorology Section with five participants (29).

The Nellis AFB Weather Station and seven field stations collected the data and made weather forecasts, which were presented to the Chief of the Test Group and Technical Advisor at briefings held daily at 1300 and 2000 hours, and also at 0300 hours on shot-days. The briefings, which took place at Nellis AFB, were very important since the decision to detonate a device on schedule depended on weather conditions (29; 38). With the exception of two participants at the AEC Control Point station, one from LASL, and one from Kirtland AFB, all Air Weather Service personnel involved in Operation RANGER were located offsite (29).

3.3.2 Security Group

Security functions at RANGER were the responsibility of the AEC test organization Security Group. Most security personnel were drawn from LASL and the Sandia Base (32). The only documented DOD participation in security at RANGER involved an estimated 30 Air Force personnel who had been sent to Nellis AFB from Brooks AFB, Texas, and McClellan AFB, California. They were used to ensure the security of the communications system of the test organization, located at Nellis AFB (22-23).

3.4 OBSERVERS

The purpose of inviting observers to the RANGER detonations was to demonstrate the AEC's ability to conduct safe nuclear testing within the continental United States. The AEC invited influential political figures, especially members of Congress, to accompany AEC and high-ranking military officials in witnessing the RANGER detonations. On shot-day, the observers were given an orientation lecture at the AEC Las Vegas office before being driven by bus to the NPG. There they were escorted by Security Group personnel to an observation area, where they witnessed the detonation. The observation area was located approximately 400 meters south of the AEC Control Point (12; 32).

The total number of observers at RANGER was 156 (32). Film badge data, however, have definitely identified only one highranking military observer: the brigadier general who was the AEC Director of Military Application (28). A Marine officer assigned to LASL and a Navy officer assigned to the U.S. Public Health Service might also have been observers at RANGER, but there is no proof of this. It is documented, however, that these two men were at RANGER (28).

CHAPTER 4

RADIATION PROTECTION AT OPERATION RANGER

The Atomic Energy Commission initiated radiological safety programs to protect RANGER participants from the ionizing radiation produced by the nuclear detonations. The AEC also developed radiological safety programs to protect the general public residing in surrounding offsite areas. The programs included ground and aerial surveys to determine the extent of radioactive fallout in offsite areas. This chapter discusses these radiological safety procedures and the personnel responsible for and involved with the procedures.

4.1 RADIATION PROTECTION FOR DOD PARTICIPANTS

The Radiological Safety Section was responsible for radiological safety operations during Operation RANGER. The Deputy Test Director, who was assigned by the Chief of the Test Group, administered the section.

The operational responsibilities of the Radiological Safety Section included:

- Providing radiological safety and orientation to personnel at the test site
- Monitoring onsite and offsite areas for radioactive fallout
- Acquiring information concerning the effects of nuclear weapons
- Acquiring knowledge to help determine the feasibility of future nuclear weapons test programs within the continental United States, specifically at the Nevada Proving Ground
- Educating and informing the general public about the nuclear weapons test program.

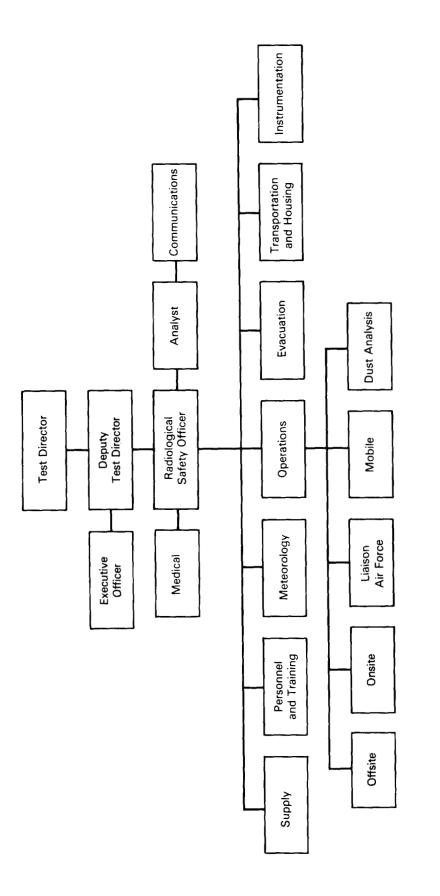
The Radiological Safety Section worked within exposure guidelines recommended by the AEC. Individual exposures were routinely limited to 3.0 roentgens. Single exposures of up to 3.0 roentgens were permitted, but only when the exposure could not be avoided in performing a necessary duty. The individual receiving this exposure would then be prohibited from any activity that might lead to additional exposure. For those personnel who were scheduled to participate in Operation GREENHOUSE, the exposure limit was 2.0 roentgens (16; 34). 11

4.1.1 Organization

The Radiological Safety Section included personnel from the AEC, the Army Corps of Engineers, and the Los Alamos Scientific Laboratory. Figure 4-1 shows the organizational structure of this group, and the table below indicates the numbers of participants (16):

PARTICIPANTS IN THE RADIOLOGICAL	SAFETY	SECTION	
LASL		40	
AEC Protective Services		6	
AEC Emergency Monitors		17	
Army Corps of Engineers		6	
7	TOTAL	69	

One of the 40 LASL personnel was the Deputy Test Director. Seven of the group held military rank, but, with the exception of one Air Force enlisted man, their service affiliation is unknown. Headquarters, USAF, and the Air Weather Service provided aircraft and aerial support services for the Radiological Safety Section (16; 28).





The Radiological Safety Section headquarters at Nellis AFB contained the communication center, storage and maintenance rooms for all monitoring equipment and instruments, a radio repair shop, and office space for the Test Director and his staff. Onsite headquarters for the section was in the Control Point building which housed the onsite monitors and their equipment. Their living quarters were at Indian Springs AFB. Members of the various mobile offsite teams were established in outlying communities. Communications among all groups were by telephone, teletype, and radio. Radio alone proved unreliable because of the distance involved and the irregularities of the terrain (16).

11

The motor pool at Nellis AFB provided transportation. Eighteen vehicles, including jeeps, sedans, and pickups, were used to transport radiological safety personnel to and from the test area. These vehicles were also used to conduct ground surveys of the test area following a nuclear detonation (16).

4.1.2 Protective Equipment and Personnel Dosimetry

The main responsibility of the Radiological Safety Section was to ensure the radiological safety of RANGER participants by minimizing their exposure to radiation. The section adopted AEC guidelines to control both external and internal exposure.

Radiological safety personnel stationed at the Control Point issued protective clothing, film badges, and other necessary supplies and instruments to personnel entering the test area (16). Each participant was issued a film badge, a pocket dosimeter, coveralls, booties, and gloves. Booties and gloves were sealed to coveralls with masking tape. Respirators were issued to the radiological safety team that made the initial survey. If radiation intensities in the test area were 0.002 roentgens per hour (R/h) or greater, as reported by the initial ground survey, the personnel at the Control Point gave respirators to personnel

entering the area (16). Individuals leaving the test area were required to return this clothing and equipment to radiological safety personnel at the Control Point. The protective clothing and respirators were laundered and cleaned, and the film badges were sent to LASL for processing (34).

Exposure records were maintained for personnel who entered the test area. Personnel leaving the test area turned in pocket dosimeters and film badges to radiological safety personnel at the Control Point. The dosimeter reading for each individual was recorded on his cumulative exposure card. Pocket dosimeter readings were used to monitor an individual's exposure initially, since it took several days for the film badge results to come back from LASL (16). When the film badge data arrived, they were also recorded on the individual's exposure card (37).

Although the report of the Radiological Safety Section (16) indicates that no exposures exceeded the 3.0 roentgen limit at RANGER, film badge records indicate that three individuals received more than 3.0 roentgens. One participant, with an exposure of 3.4 roentgens, was from the Office of the Chief of Engineers. The other two were Navy personnel from AFSWP and Joint Task Force 7. Their exposures were 5.32 and 3.21 roentgens, respectively (14; 28).

Ground personnel removing filter paper samples from sampling aircraft took special precautions to minimize and control exposure to gamma and beta radiation. They used long-handled tongs to remove and transfer the filter paper samples from the aircraft to the carrying case. Each member of the sample removal team wore two film badges, one on his shirt pocket and the other on the cuff at his wrist. He also wore protective clothing, including coveralls, rubber gloves, booties, caps, and a respirator (16).

4.1.3 Onsite and Offsite Monitoring Operations

Weeks before the first detonation, Air Weather Service crews made routine observations of the lower and upper air movements at the test site and surrounding area. Mobile teams of monitors surveyed both onsite and offsite areas to determine background levels of radiation. The monitoring teams used several types of survey meters to measure beta and gamma radiation levels in onsite and offsite areas. Some of the detectors were the T1B Ion Chamber, the Victoreen 263A, and the National Technical Lab MX-5 (16). The monitoring teams also took water samples from Lake Mead as part of this preliminary monitoring procedure (16).

E E

Onsite Monitoring Operations

Monitors conducted ground surveys from several minutes to several hours after each detonation. The initial survey party probably consisted of three or four men with a two-way radio and radiation survey meters, who entered the shot area and took radiation intensity readings at predetermined distances from The team radioed this information to the Control ground zero. Point. Monitors resurveyed the shot area at various times after Onsite monitoring operations were based at each detonation (16). Indian Springs AFB, but the monitoring teams operated from the Control Point, 13 kilometers south of ground zero. Monitoring teams and other personnel entered the test area from this point (16).The Control Point was not in the path of any fallout generated by the detonations. Although Radiological Safety Section personnel did not prepare isointensity maps of the RANGER detonations at the time of the operation, maps based on reconstructed radiation intensity data are available and are included in the shot chapters of this volume (17).

Offsite Monitoring Operations

Monitoring teams also surveyed areas outside the NPG. Five to ten teams, each consisting of three men in a radio-equipped vehicle, surveyed to a distance of 320 kilometers from ground zero (16; 34). They were in radio and telephone contact with radiological safety headquarters at Nellis AFB and with radiological safety personnel at the test site. Before each shot, they determined background radiation levels in the regions where forecasts indicated that the cloud would pass. They continued to monitor these regions for radiation as the cloud passed over their locations (34).

The offsite ground monitoring teams were usually supported by two aircraft, a C-47 from the Air Weather Service and a B-17 from the Air Force Cambridge Research Laboratory. The aircraft, which were airborne at the time of each detonation, surveyed the terrain and tracked the cloud resulting from the detonation as it moved away from ground zero. Information on the cloud path was also radioed to radiological safety headquarters at Nellis AFB and to the radiological safety Control Point at the test site. This information was then used to guide ground monitoring teams to specific areas in the cloud's path (16; 34).

4.1.4 Decontamination

The Radiological Safety Section was responsible for the decontamination of all personnel, vehicles, and helicopters participating in Operation RANGER. The group conducted decontamination operations at a station 30 meters from the Control Point building. Personnel and vehicles leaving the test area were required to report to this station and be checked for radioactive contamination. If gamma readings greater than 0.007 R/h were registered on the surface of vehicles or outer garments of personnel, decontamination procedures were instituted (16).

Personnel

Radiological safety personnel cleaned surface contamination from participants arriving at the decontamination station. They used an industrial vacuum cleaner to remove much of the dust and dirt from the surface of the garments. Test participants then removed respirators and protective clothing, turned in their film badges and pocket dosimeters, and were checked for radioactive contamination. If readings of 0.007 R/h or more were found, the individual was required to remove all clothing and take a shower. After showering, the individual again was monitored. When radiation readings were less than 0.002 R/h on the skin surface, he was issued fresh clothing and released.

11

During the time between Shots BAKER and EASY, one incident of contamination of SWC personnel was reported. On 30 January, a helicopter with two courier aircraft crewmen landed at Frenchman Flat to inspect the dry lake landing strip. It had snowed earlier, and SWC personnel feared the lake might be too soft for landing operations. The trip proved that the lake was satisfactory for operations. While checking the lake area, however, the two crewmen also "kicked around in some of the damper spots of the lake bed, not knowing at the time that these wet spots were highly radioactive" (2). Upon returning to the Control Point, the men were surveyed and decontaminated after radioactivity was found on the shoes of one of the crewmen (2).

Vehicles

Vehicles were parked in designated areas adjacent to the decontamination station. A team of radiological safety personnel monitored the vehicles for radioactivity and decontaminated them if radiation readings of 0.007 R/h or higher were detected. To clean the vehicles, they used the same type of vacuum cleaner used to decontaminate personnel. They vacuumed all surfaces, including running boards, floorboards, and under-surfaces of fenders. They then resurveyed the vehicles. If the vehicles

were still contaminated, they washed and rinsed them. When radiation intensities were reduced to less than 0.007 R/h, they returned the vehicles to service. For the later RANGER shots, the rented civilian vehicles were given an industrial steam cleaning to ensure removal of all radiation before being returned to civilian use. Decontamination personnel used a portable steam generator and sprayer for the steam-cleaning operation (16; 34).

Aircraft

Decontamination of the aircraft used in cloud sampling, aerial surveys, and cloud tracking was the responsibility of two teams from Headquarters, USAF. Two five-man teams surveyed and decontaminated the aircraft after each mission. Each team member wore a film badge and protective clothing.

After landing at Nellis AFB, the aircraft taxied to a designated area. Decontamination teams surveyed the aircraft to determine the initial level of contamination. They washed and rinsed contaminated aircraft before resurveying them. If radiation levels greater than 0.007 R/h were detected, they again washed the aircraft using a specially formulated detergent. This procedure was repeated until radioactivity on the aircraft had decreased to 0.007 R/h (31; 34).

CHAPTER 5

11

DOSIMETRY FOR DEPARTMENT OF DEFENSE PERSONNEL AT OPERATION RANGER

This chapter summarizes the data available as of February 1982 on the radiation doses received by Department of Defense personnel during their participation in various military and scientific activities during Operation RANGER. This information is based on research that identified the participants, their unit of assignment, and their doses.

5.1 PARTICIPATION DATA

The identity of participants was determined from several sources:

- The report of the Radiological Safety Officer provided information about the radiological safety personnel and programs at RANGER (16).
- Weapons test reports for AFSWP and other scientific projects often identified personnel, units, and organizations that participated in RANGER.
- After-action reports, security rosters, and vehicleloading rosters identified some participants.
- Morning reports, unit diaries, and muster rolls identified personnel assigned to participating units, absent from their home units, or in transient status for the purpose of participating in a nuclear weapons test.
- Official travel or reassignment orders provided information on the identity of transient or assigned personnel participating in the nuclear weapons tests.
- Discharge records, maintained by all services, aided in identification.
- A widely publicized national call-in campaign sponsored by the Department of Defense has identified some of the nuclear weapons test participants.

5.2 DOSIMETRY RECORDS

Most of the dosimetry data for Operation RANGER were derived from film badge records (14). As stated in Chapter 4, dosimetry records were maintained by the Radiological Safety Section for each participant at RANGER.

During Operation RANGER, the film badge was the primary device used to measure the radiation dose received by individual participants. The film badge, normally worn at chest level on the outside of clothing, was designed to measure the wearer's exposure to gamma radiation from external sources. The film badge was insensitive, however, to neutron radiation and did not measure the amount of radioactive material, if any, that may have been inhaled or ingested.

Radiological safety personnel issued, received, and interpreted film badges during Operation RANGER. They used manual clerical procedures to record film badge data onto file cards. A dosimetry card was maintained for each participant (5; 37). At the conclusion of the operation, it was the intent of the services to send individual dose records to each participant's home station for inclusion in his records. When the individual left the service, his records were retired to a Federal records repository.

The film badge data summarized in this chapter were obtained from the following sources:

• <u>Historical files of the Reynolds Electrical and</u> <u>Engineering Company</u>, the prime support contractor to the Department of Energy (and previously to the AEC Nevada Operations office). REECo has provided support at the Nevada Test Site since 1952. REECo assumed responsibility for onsite radiological safety after Operation TEAPOT in July 1955, and, consequently, has collected available dosimetry records for nuclear test participants at all nuclear testing operations from 1945 to the present. REECo has on microfilm all available exposure records for individuals working under the Joint Test Organization at Operation RANGER (28).

 Military medical records, maintained at the National Personnel Records Center, St. Louis, Missouri, for troops separated from military service, or at the Veterans Administration, for individuals who have filed for disability compensation or health benefits. Unfortunately, many records were destroyed in a fire at the St. Louis repository in July 1973. That fire destroyed 13 to 17 million Army records for personnel discharged through 31 December 1959, and for members of the Army Air Corps/Air Force discharged through 31 December 1963.

11

5.3 DOSIMETRY DATA FOR OPERATION RANGER PARTICIPATION

This section presents data on the gamma radiation doses received by DOD participants during RANGER. These doses are presented in tables 5-1 through 5-6, which give the following information by service or units (14):

- The number of personnel identified by name
- The number of personnel identified by both name and film badge
- The average gamma exposure in roentgens
- The distribution of these exposures.

Table 5-1 summarizes all exposures for each service affiliation. In addition to the Army, Navy, Marine Corps, and Air Force designations, the table has data for scientific personnel, contractors, and affiliates. Tables 5-2 through 5-6 provide information about the gamma exposures received by the various participants. In these tables, distributions and averages are given by unit.

	Personnel Personnel Identified	Average Gamma	Gamma Exposure (Roentgens)					
Service	Identified by Name	by Name and by Film Badge	Exposure (Roentgens)	<.1	.1-1.0	1.0-3.0	3.0-5.0	5.0+
Army	14	14	0.871	1	9	3	1	0
Navy	3	2	4.265	0	0	0	1	1
Marine Corps	1	1	0.820	ο	1	0	0	0
Air Force	202	4	0.062	3	1	0	0	0
Scientific Personnel, Contractors, and Affiliates	42	42	0.618	9	27	6	0	0
TOTAL	262	63	0.758	13	38	9	2	1

Table 5-1: DISTRIBUTION OF GAMMA RADIATION EXPOSURES FOR OPERATION RANGER PARTICIPANTS BY AFFILIATION

Table 5-2: DISTRIBUTION OF GAMMA RADIATION EXPOSURES FOR ARMY PERSONNEL AND AFFILIATES, OPERATION RANGER

	Personnel	Personnel Identified	Average' Gamma	Gamma Exposure (Roentgens))
Units	Identified by Name	by Name and by Film Badge	Exposure (Roentgens)	<.1	.1-1.0	1.0-3.0	3.0-5.0	5.0+
Army Chemical Center	2	2	0.220	0	2	0	0	0
Armed Forces Special Weapons Project	1	1	0.900	0	1	0	0	0
Camp Lee, VA	1	1	0.330	0	1	0	O	0
Corps of Engineers, Fort Belvoir, VA	1	1	1.900	0	0	1	0	0
Evans Signal Laboratory	1	1	0.360	0	1	0	о	0
Los Alamos Scientific Laboratory	2	2	0.400	1	1	0	0	0
Navał Radiological Defense Laboratory	1	1	0.140	0	1	0	0	0
Office Chief of Engineers	4	4	1.740	0	1	2	1	0
Office of the Surgeon General	1	1	0.360	0	1	0	0	0
TOTAL	14	14	0.871	1	9	3	1	0

	Personnel Personnel Identified		Average Gamma	Gamma Exposure (Roentgens)					
Units	Identified by Name	by Name and by Film Badge	Exposure (Roentgens)	<.1	.1-1.0	1.0-3.0	3.0-5.0	5.0+	
Armed Forces Special Weapons Project	1	1	5.320	0	0	0	0	1	
Joint Task Force 7	1	1	3.210	ο	0	0	1	0	
Observers	1	0							
TOTAL	3	2	4.265	0	0	0	1	1	

Table 5-3: DISTRIBUTION OF GAMMA RADIATION EXPOSURES FOR NAVY PERSONNEL AND AFFILIATES, OPERATION RANGER

Table 5-4: DISTRIBUTION OF GAMMA RADIATION EXPOSURES FOR MARINE CORPS PERSONNEL AND AFFILIATES, OPERATION RANGER

	Personnel	Personnel Identified Ga		Average Gamma Exposure (Roentgens					
Units	Identified by Name	by Name and by Film Badge	Exposure (Roentgens)	<.1	.1-1.0	1.0-3.0	3.0-5.0	5.0+	
U.S. Navy Administrative Unit, Sandia Base, NM	1	1	0.820	0	1	0	0	0	
TOTAL	1	1	0.820	0	1	0	0	0	

	Personnel	Personnel Identified	Average Gamma		Gamma E	xposure (F	Roentgens	
Units	Identified by Name	by Name and by Film Badge	Exposure (Roentgens)	<.1	.1.1.0	1.0-3.0	3.0-5.0	5.0+
Air Force Cambridge Research Center	1	0						
Air Research and Development Command	1	0						
Air Weather Service	1	0						
Special Weapons Command	5	0						
7th Aviation Squadron	1	0						
9th Weather Squadron	15	о						
55th Reconnaissance Squadron Weather	1	о						
57th Reconnaissance Squadron	1	0						
301st Bombardment Wing	1	0						
330th Bombardment Squadron	1	о						
373rd Reconnaissance Squadron (VLR) Weather	1	O						
374th Reconnaissance Squadron (VLR) Weather	33	0						
513th Reconnaissance Squadron (VLR) Weather	47	о						
550th Aviation Squadron	1	0						
1009th Special Weapons Squadron	5	3	0.076	2	1	0	0	0
1131st Special Activity Squadron	1	0						
2059th Air Weather Wing (DET)	5	0						
2060th Mobile Weather Squadron	29	0						
3171st Electronics Group	1	0						
3595th Pilot Training Wing	15	0						
4901st Support Wing (A)	1	o						
4914th Flight Operations Squadron	4	0						
4925th Special Weapons Group	7	0						
4950th Test Group (N)	1	o						
Unknown *	23	1	0.020	1	0	0	0	0
TOTAL	202	4	0.062	3	1	0	0	0

Table 5-5: DISTRIBUTION OF GAMMA RADIATION EXPOSURES FOR AIR FORCE PERSONNEL AND AFFILIATES, OPERATION RANGER

* Unit information is unavailable.

Table 5-6: DISTRIBUTION OF GAMMA RADIATION EXPOSURES FOR SCIENTIFIC PERSONNEL, CONTRACTORS, AND AFFILIATES, OPERATION RANGER

	Personnel Identified G		Average Gamma Gamma Exposure (Roen)
Units	Identified by Name	by Name and by Film Badge	Exposure (Roentgens)	<.1	.1-1.0	1.0-3.0	3.0-5.0	5.0+
DOD Civilians	42	42	0.618	9	27	6	0	0
TOTAL	42	42	0.618	9	27	6	0	0

SHOT ABLE SYNOPSIS

AEC TEST SERIES:	RANGER
DOD EXERCISE:	None
DATE/TIME:	27 January 1951, 0545 hours
YIELD:	1 kiloton
HEIGHT OF BURST:	1,060 feet above ground

- Purpose of Test: To test nuclear device designs proposed for Operation GREENHOUSE.
- DOD Objective: To collect data on the effects of gamma and thermal radiation from a nuclear detonation.
- Weather: At shot-time, the temperature at the surface was -2.0° C, the relative humidity was 73 percent, and the atmospheric pressure was 13.1 psi. The surface winds were nearly calm. Winds were 18 knots from the west at 10,000 feet and 30 knots from the west at 20,000 feet.
- Radiation Data: The initial ground survey found that onsite radiation greater than 0.03 R/h was confined to an area 460 meters from ground zero, reaching a maximum intensity of 0.75 R/h near ground zero. Intensities exceeding background radiation were detected 3,200 meters from ground zero.
- Participants: Special Weapons Command; Headquarters, USAF; Army Corps of Engineers; Air Weather Service; Office of the Quartermaster General, Army; Office of the Surgeon General, Army; Strategic Air Command; Air Training Command; Air Research and Development Command; Air Force Cambridge Research Laboratory; Santa Fe Operations Office; Los Alamos Scientific Laboratory; Sandia Corporation; EG&G; Atomic Energy Commission.

CHAPTER 6

Н

SHOT ABLE

Shot ABLE, the first nuclear test of Operation RANGER, was detonated on 27 January 1951 at 0545 hours Pacific Standard Time in Frenchman Flat at UTM coordinates 923758. ABLE, a developmental device designed by the Los Alamos Scientific Laboratory, was airdropped from a B-50 aircraft flying 19,700 feet above the ground.* The device, which detonated 1,060 feet above the terrain, had a yield of one kiloton (15; 17).

At shot-time, the temperature at the surface was -2.0 degrees Celsius, and the winds at the surface were nearly calm. At 10,000 feet, winds were 18 knots from the west, and at 20,000 feet, winds were 30 knots from the west. The top of the nuclear cloud reached an altitude of 17,000 feet and moved east from the point of detonation (17).

The Scientific Tests Section, part of the AEC Test Group, fielded eight experiments at Shot ABLE. Twelve DOD participants took part in these experiments. An estimated 246 Air Force personnel engaged in air support. The Radiological Safety Section, part of the AEC Test Group, included the following personnel: one civilian and four officers from the Army Corps of Engineers, two officers from the Army Medical Corps, one Army officer and one Air Force enlisted man from LASL, and one officer whose service branch is unknown. An additional 86 Air Force participants were involved in communications security for the Security Group and in weather support for the Meteorology Section, discussed in chapter 3. Military and civilian officials took part in a program for observers, also discussed in chapter 3 (19; 28; 30).


^{*}Ground zero at Frenchman Flat was 3,140 feet above mean sea level.

6.1 DEPARTMENT OF DEFENSE PARTICIPATION IN SCIENTIFIC TESTS SECTION ACTIVITIES AT SHOT ABLE

Department of Defense personnel took part in eight of the 16 experiments fielded by the Scientific Tests Section at Shot ABLE. This section details DOD participation in five of these experiments: Protection Afforded by Field Fortifications against Gamma Radiation from an Air-burst Atomic Bomb, Thermal Effects Program, Thermal and Ionizing Radiation Measurements, Analysis of Fireball Growth at RANGER, and Gamma Radiation Exposure as a Function of Distance. Two of the remaining three experiments, Radiochemical Results and Fractionation of Cloud Particles by Shearing Winds, were primarily LASL projects. The cloud-sampling aircraft discussed in section 6.2, Air Support Activities, provided support for these experiments. The final experiment, Atmospheric Conditions and Their Effects on Atomic Clouds at the Nevada Test Site, was conducted by the Air Weather Service following Operation RANGER to analyze weather data collected for ABLE and the other RANGER shots. Chapter 3 includes information common to all of these experiments.

Protection Afforded by Field Fortifications against Gamma Radiation from an Air-burst Atomic Bomb was conducted by the Army Chemical Center to determine the degree of shielding afforded against gamma radiation emitted by a nuclear airburst. The afternoon before the shot, two participants from the Army Chemical Center and one from the Army Corps of Engineers placed film packets in 11 of 14 fortifications. Figure 6-1 shows which positions were instrumented. These three men also placed four film packets at ground positions 370, 730, 1,100, and 1,460 meters west of ground zero. The same DOD personnel retrieved the film packets, completing recovery by 1100 hours on shot-day (30).

The Thermal Effects Program was conducted by the Office of the Quartermaster General (Army). The objective was to obtain



[]

Figure 6-1: FIELD FORTIFICATIONS AT SHOT ABLE

data on the thermal hazard of a nuclear detonation to various materials and finishes (30).

Before the detonation, the experiment's one participant placed test panels belonging to the Office of the Quartermaster General, Naval Material Laboratory, and National Bureau of Standards at the following distances from ground zero:

Distance (meters)	Agencies
730	Quartermaster General
910	Quartermaster General, Naval Material Laboratory, National Bureau of Standards
1,100	Quartermaster General, Naval Material Laboratory
1,460	Quartermaster General, Naval Material Laboratory, National Bureau of Standards
1,830	Quartermaster General
2,290	Quartermaster General

The participant also placed panels in the foxholes constructed for the gamma radiation experiment. He later recovered the panels (30).

The third scientific experiment with DOD field participation was Thermal and Ionizing Radiation Measurements, performed by a civilian under contract to the Office of the Surgeon General (Army). The objectives were to (30):

- Collect data on the degree of biological burns produced by nuclear thermal radiation and correlate these data with flashburn experiments
- Determine the time rate of delivery of thermal radiation from the nuclear detonation.

To obtain information for the first objective, the participant placed five plywood panels containing 14 different textile fabrics at distances of 2,740, 2,290, 1,830, 1,460, and 1,280 meters west of ground zero. Each fabric test panel was exposed with a thermal radiation detector panel consisting of heat-sensitive paper and two grades of white paper on a plywood backing. The participant retrieved the panels after the shot area was declared safe for reentry (30). 11

To obtain information for the second objective, the civilian placed a turntable coated with heat-sensitive paper 1,460 meters northwest of ground zero. However, the turntable ran down before the detonation because of faulty timing (30).

The objective of Analysis of Fireball Growth, conducted by LASL, was to analyze the fireball growth and yield determination by studying film from cameras at photography stations 3.2 kilometers southeast and northeast of ground zero. A special LASL group, consisting of three civilian employees and one Army, one Navy, and one Air Force participant, retrieved film from the photography stations after ABLE and returned it to LASL for analysis (19; 28).

Gamma Radiation Exposure as a Function of Distance was conducted by the Sandia Corporation. To measure gamma radiation at different distances during and immediately following a nuclear detonation, 41 film badges were placed at 90-meter intervals from ground zero along the West Access Road and the South Access Road. One film badge was positioned at ground zero. To measure residual neutron-induced activity, film badges were also placed in lead cylinders with 10-centimeter-thick walls along the West Access Road 270, 550, 820, 1,100, and 1,370 meters from ground To measure the fraction of initial gamma radiation zero. reaching the film badges, the badges were placed in "mousetrap gadgets" (devices designed to shield the film badges from residual radiation) 460, 910, and 1,830 meters from ground zero along the West Access Road (30).

Personnel began recovering film badges within one to two hours after the shot and finished within five to six hours. Military personnel assisting in the placement and recovery of the film badges included one Navy participant from Field Command, AFSWP; one Navy participant from LASL; and one participant from the Army Corps of Engineers. Three Sandia Corporation employees also took part in the experiment (28; 30; 34).

Specific details regarding personnel activities during this experiment have not been documented, but one report states that the Navy participant from Field Command, AFSWP, placed and retrieved film badges 370 and 730 meters from ground zero along the West Access Road (34).

6.2 DEPARTMENT OF DEFENSE PARTICIPATION IN AIR SUPPORT SECTION ACTIVITIES AT SHOT ABLE

The Special Weapons Command and Headquarters, USAF, both with air control centers at Nellis AFB, Nevada, directed air support missions at Shot ABLE. SWC directed and conducted the airdrop, the emergency aircraft mission, the courier service, and the helicopter support of the aerial surveys conducted by the Radiological Safety Section. SAC conducted the SWC photography mission. Headquarters, USAF, personnel supervised the cloud sampling, cloud tracking, and, along with SWC, the aerial surveys. They also coordinated activities associated with the Atomic Energy Detection System. The Air Weather Service provided most of the aircraft and crews for air missions supervised by Headquarters, USAF.

SWC support missions involved eight aircraft and an estimated 122 SWC personnel. Of these personnel, 56 were air crew and emergency team members, while the others were ground crew members, radiological safety monitors, air operations control personnel, and administrative staff. Headquarters, USAF,

test and support missions involved 11 aircraft and an estimated 124 Air Force personnel. Of these personnel, an estimated 57 were aircraft crew members, while the others were ground crew personnel, radiological safety monitors, air operations control personnel, and administrative staff (2-3; 4; 13; 25; 38). Table 6-1 identifies the aircraft and the estimated numbers of DOD personnel engaged in air support activities.

6.2.1 Delivery

A B-50 aircraft delivered the ABLE nuclear device. Two other aircraft, a B-50 and a C-47, accompanied the drop aircraft for the purpose of documentary photography and emergency assistance, respectively.

The B-50 drop aircraft, with a crew of 11 from the 4925th Special Weapons Group, left Kirtland AFB at 0115 hours on shotday and flew at an altitude of 14,000 feet to Indian Springs AFB. Upon reaching the Indian Springs area, the aircraft descended to 10,000 feet and proceeded to the north of ground zero. At 0350 hours, the crew began inserting the nuclear capsule into the device, completing this task at 0434. The aircraft then climbed to its bombing height of 19,700 feet. It completed its first practice run at 0507 and its second practice run at 0520. At. 0527, the bomb-bay doors were opened, and at 0534, the B-50 began its bombing run. At exactly 0544:05 hours, the device was released. The B-50 then returned to Kirtland AFB, arriving at 0750 hours (3-4).

The B-50 documentary photography aircraft, with a crew of 11 from SAC, left Kirtland AFB at 0105, ten minutes before the drop aircraft. It accompanied the drop aircraft to the NPG, maintaining an altitude of 16,000 feet. During the practice and bombing runs, the photography aircraft remained five to six kilometers behind and 2,000 feet above the drop aircraft. After

Mission	Type of Aircraft	Number of Aircraft	Unit of Origin	Staging Base	Estimated DOD Personnel
Airdrop	B-50	1	4925th Special Weapons Group	Kirtland AFF	3 11
Photog- raphy	B-50	1	SAC	Kirtland AFE	3 11
Emer- gency	C-47	1	4925th Special Weapons Group	Kirtland AFF	3 14
Cloud Sampling	B-29	2	374th Recon Squadron (VLR) Weather	Nellis AFB	20
Cloud Tracking	B-29	1	374th Recon Squadron (VLR) Weather	Nellis AFB	11
	B-29	1	374th Recon Squadron (VLR) Weather	McClellan AH	7B 11
Aerial Surveying	H-13	1	4925th Special Weapons Group	AEC Control Point	2
	H-19	1	4925th Special Weapons Group	AEC Control Point	3
	C-47	1	Air Weather Service	Nellis AFB	6
	B-17	1	Cambridge Research Laboratory	Nellis AFB	9
Courier Service	B-25	3	4901st Support Wing (Atomic)	Indian Sprin AFB	ngs 15
AEDS	B-29	5	Air Weather Service	Barksdale AF Robins AFB	Ъ, 60
i.	B-29	*	Air Weather Service	Air Force ba in Alaska, C Japan, and S Arabia	luam,

Table 6-1: SUMMARY OF AIR SUPPORT ACTIVITIES, SHOT ABLE

*Unknown

completing its photography assignment, it returned to Kirtland AFB, arriving there at 0745 hours (3-4).

The C-47 emergency aircraft, with a crew of four and a disaster team of ten from the 4925th Special Weapons Squadron, left Kirtland AFB at 0117 hours, two minutes after the drop aircraft. It followed the drop aircraft at an altitude of 12,000 feet to the vicinity of Las Vegas, where it descended to 10,000 feet and flew a holding pattern until the drop aircraft had completed its mission. The C-47 then returned to Kirtland AFB, arriving at 0823 hours (3-4).

6.2.2 Cloud Sampling

Cloud sampling was performed in conjunction with two Scientific Tests Section experiments, Radiochemical Results and Fractionation of Cloud Particles by Shearing Winds. To support these experiments, two B-29 cloud samplers, each with a crew of ten from the 374th Reconnaissance Squadron (Very Long Range) Weather, left Nellis AFB at 0245 and 0250 hours, respectively. Each aircraft penetrated the cloud several times. The first aircraft completed its initial cloud penetration two hours after the detonation and continued its sampling runs for about 50 minutes. The second aircraft made passes through the cloud for approximately one hour to obtain its samples (6; 13; 20; 25; 38).

6.2.3 Cloud Tracking

Two B-29 aircraft flew cloud-tracking missions over and beyond the Nevada Proving Ground. One B-29, with a crew of 11 from the 374th Reconnaissance Squadron (Very Long Range) Weather, left Nellis AFB at 0350 hours to track the cloud and returned to base within 12 hours. A second B-29, also with a crew of 11 from the 374th Reconnaissance Squadron (Very Long Range) Weather, replaced the first B-29, which was starting to run low on fuel. It left from and returned to McClellan AFB (6; 13; 20; 25; 38).

6.2.4 Aerial Surveys

Aerial survey aircraft at Shot ABLE included one SWC helicopter that monitored the area immediately around ground zero and another that performed courier service. In addition, a C-47 and a B-17 aircraft surveyed both onsite and offsite areas. The C-47 left Nellis AFB at 0750 hours with a crew of six from the Air Weather Service. The B-17 left Nellis AFB at 0755, with a crew of nine from the Air Force Cambridge Research Laboratory (6).

The SWC H-19 helicopter, with a crew of three from the 4925th Special Weapons Group, made three postshot trips to the ground zero area to monitor the area and to retrieve scientific On its first trip, the helicopter left the AEC Control data. Point at 0559 and returned at 0618 hours. The H-19 helicopter began its second trip to the ground zero area at 0625 and returned to the Control Point at 0719. Its third trip started at 0800 and was completed at 0812. At 1027, the H-19 left for Indian Springs AFB carrying scientific data for the B-25 courier aircraft: it arrived at 1045 hours. The SWC H-13 helicopter did not fly any aerial survey missions at ABLE, but was instead assigned to deliver scientific data to the courier aircraft at Indian Springs AFB, leaving the Control Point at 1010 and arriving at the base at 1031. The H-13 had a crew of two from the 4925th Special Weapons Group (4).

6.2.5 Courier Service

After the sampling missions had been completed, three B-25 aircraft left Indian Springs AFB on shot-day to deliver cloud samples, instrumentation, and other results from the scientific experiments to Kirtland AFB for later transport to LASL via commercial contract carrier. The couriers aboard these aircraft were LASL civilians, and the aircrews were from the 4901st Air Support Wing (2-4).

The first B-25, with a crew of five and a LASL courier onboard, left Indian Springs AFB for the Frenchman Flat landing strip at 0623. It reached Frenchman Flat at 0640, picked up scientific samples, instrumentation, and data, and left Frenchman Flat at 0659 for Kirtland AFB, arriving at 0905 hours (3-4).

The second B-25, with a crew of five and a LASL courier, left Indian Springs AFB for the Frenchman Flat landing strip at 0652. It reached Frenchman Flat at 0708, picked up scientific samples and materials, and left Frenchman Flat at 0742 for Kirtland AFB, arriving there at 0951 hours (3-4).

The third B-25, with a crew of five and a LASL courier, left Indian Springs AFB for Nellis AFB at 1040 and arrived there at 1102. After receiving cloud samples from Headquarters, USAF, personnel, it left for Kirtland AFB at 1140, arriving at 1331 hours (3-4).

6.3 RADIATION PROTECTION AT SHOT ABLE

The information available for Shot ABLE includes results of onsite and offsite radiological monitoring and decontamination procedures.

Monitoring

The initial ground survey began almost immediately after the shot and was conducted by a team of three, equipped with a two-way radio and alpha, beta, and gamma survey meters. Monitors first encountered gamma radiation intensities exceeding background level at about 3,200 meters west of ground zero. They then took radiation readings at 460-meter intervals and radioed the results to the Control Point. At 460 meters from ground zero, they detected a gamma intensity of 0.03 R/h. From this point, they took radiation readings at 90-meter intervals. Monitors found a maximum gamma intensity of 0.75 R/h near ground

zero about 90 minutes after the shot (16). They did not detect alpha radiation at any location. Figure 6-2 shows a reconstructed isointensity map based on this initial survey (17).

Because there were not enough monitors, subsequent ground surveys in the shot area were unsystematic and uncoordinated. Only a few radiation measurements were taken in the shot area after the initial survey was completed. These measurements indicated that induced radioactivity in the area around ground zero had a half-life of about eight hours (16).

Offsite ground monitoring teams concentrated their efforts in the area east of ground zero, because the Shot ABLE cloud had drifted in that direction. The maximum gamma intensity encountered by any monitoring team was 0.0002 R/h, only slightly greater than the normal background level (16; 34). Two aircraft, a C-47 and a B-17, conducted offsite aerial surveys up to about 320 kilometers from ground zero. Neither aircraft encountered any detectable radiation intensities (16).

Decontamination

Onsite personnel were monitored at the decontamination center about 30 meters from the Control Point. No significant contamination was found on participants, but some of the protective booties they were wearing showed gamma intensities of 0.006 R/h (16).

Vehicles were decontaminated at the same location. Decontamination personnel found that the areas most contaminated were the running boards, floorboards, tires, and mudguards. The highest intensity encountered at any of these locations was 0.03 R/h. In all cases, vacuuming and washing reduced the radioactivity to less than 0.007 R/h (16).

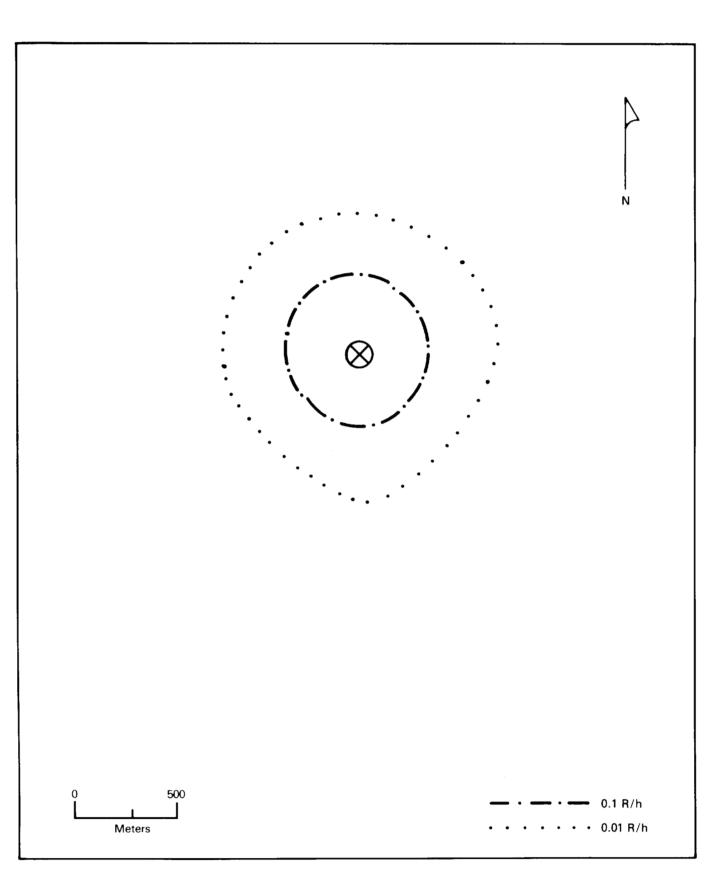


Figure 6-2: RECONSTRUCTED ISOINTENSITY MAP OF ABLE, ONE HOUR AFTER DETONATION

The crews of the two B-29 sampling aircraft were monitored for radiation at Nellis AFB. Decontamination personnel found an average of 0.2 to 0.3 R/h of gamma radiation on some of the crew members. Showering and a change of clothing removed the contamination.

The sampling aircraft were also monitored at Nellis AFB. Decontamination personnel detected average gamma intensities of 0.73 and 0.16 R/h on the aircraft immediately after landing. The first washing reduced these levels to 0.045 and 0.01 R/h, respectively. The final washing further reduced the radioactivity to 0.017 and 0.004 R/h, respectively. The washing effluent was allowed to run off the ramp into the desert sand. Decontamination procedures removed over 95 percent of the radiation on the aircraft (31; 38).

SHOT BAKER SYNOPSIS

AEC TEST SERIES:RANGERDOD EXERCISE:NoneDATE/TIME:28 January 1951, 0552 hoursYIELD:8 kilotonsHEIGHT OF BURST:1,080 feet above ground

H

- Purpose of Test: To test nuclear device designs proposed for Operation GREENHOUSE.
- DOD Objective: To collect data on the effects of gamma and thermal radiation from a nuclear detonation.
- Weather: At shot-time, the temperature at the surface was -2.8° C, the relative humidity was 87 percent, and the atmospheric pressure was 13.04 psi. The winds were six knots from the south-southwest at the surface, 13 knots from the west at 10,000 feet, and 33 knots from the west-northwest at 30,000 feet.
- Radiation Data: Soon after the detonation, onsite induced activity greater than 0.3 R/h was confined to an area 460 meters from ground zero; intensities climbed to 16.0 R/h within 90 meters of ground zero. Lighter activity, ranging from 0.0001 R/h to 0.3 R/h, was confined to an area 3,200 to 460 meters from ground zero.
- Participants: Special Weapons Command; Headquarters, USAF; Army Corps of Engineers; Air Weather Service; Office of the Quartermaster General, Army; Office of the Surgeon General, Army; Strategic Air Command; Air Training Command; Air Research and Development Command; Air Force Cambridge Research Laboratory; Santa Fe Operations Office; Los Alamos Scientific Laboratory; Sandia Corporation; EG&G; Atomic Energy Commission.

CHAPTER 7

SHOT BAKER

Shot BAKER, the second nuclear test of Operation RANGER, was detonated on 28 January 1951 at 0552 hours Pacific Standard Time in Frenchman Flat at UTM coordinates 923758. BAKER, a developmental device designed by the Los Alamos Scientific Laboratory, was airdropped from a B-50 aircraft flying 19,700 feet above the ground. The device, which detonated 1,080 feet above the terrain, had a yield of eight kilotons (15; 17).

At shot-time, the temperature at the surface was -2.8 degrees Celsius, and the surface winds were from the southsouthwest at six knots. Winds were 13 knots from the west at 10,000 feet, 23 knots from the west-northwest at 20,000 feet, and 33 knots from the west-northwest at 30,000 feet. The top of the cloud resulting from Shot BAKER reached an altitude of 35,000 feet and moved southeast from the point of detonation (17).

The Scientific Tests Section fielded seven experiments at Shot BAKER. Eleven DOD participants took part in these experiments. An estimated 236 Air Force personnel engaged in air support for BAKER. The Radiological Safety Section included the following personnel: one civilian and four officers from the Army Corps of Engineers, two officers from the Army Medical Corps, one Army officer and one Air Force enlisted man from LASL, and one officer whose service affiliation is unknown. An additional 86 Air Force participants were involved in communications security for the Security Group and in weather support for the Meteorology Section, discussed in chapter 3. Military and civilian officials took part in a program for observers, also discussed in chapter 3 (19; 28; 30).

7.1 DEPARTMENT OF DEFENSE PARTICIPATION IN SCIENTIFIC TESTS SECTION ACTIVITIES AT SHOT BAKER

Department of Defense personnel took part in seven of the 15 scientific experiments conducted by the Scientific Tests Section at Shot BAKER. This section details DOD participation in four of Protection Afforded by Field Fortifications these experiments: against Gamma Radiation from an Air-burst Atomic Bomb, Thermal Effects Program, Analysis of Fireball Growth at RANGER, and Gamma Radiation Exposure as a Function of Distance. Two of the remaining three experiments, Radiochemical Results and Fractionation of Cloud Particles by Shearing Winds, were primarily LASL projects. The cloud-sampling aircraft discussed in section 7.2, Air Support Activities, provided support for these experiments. The final experiment, Atmospheric Conditions and Their Effects on Atomic Clouds at the Nevada Test Site, was conducted by the Air Weather Service following Operation RANGER to analyze weather data collected for BAKER and other RANGER shots. Chapter 3 includes information common to all of these experiments.

Protection Afforded by Field Fortifications against Gamma Radiation from an Air-burst Atomic Bomb was conducted to determine the protection afforded against gamma radiation emitted by a nuclear airburst. The afternoon before the shot, two participants from the Army Chemical Center and one from the Army Corps of Engineers placed film packets in 11 of 14 fortifications. In addition, they placed one LASL neutron detector in each of three foxholes. Figure 7-1 shows the instrumented foxholes. The three men also placed four film packets at ground positions 370, 730, 1,100, and 1,460 meters west of ground zero. After the area was opened for recovery, the three personnel began retrieving the film packets. They completed recovery by 0912 hours (30).

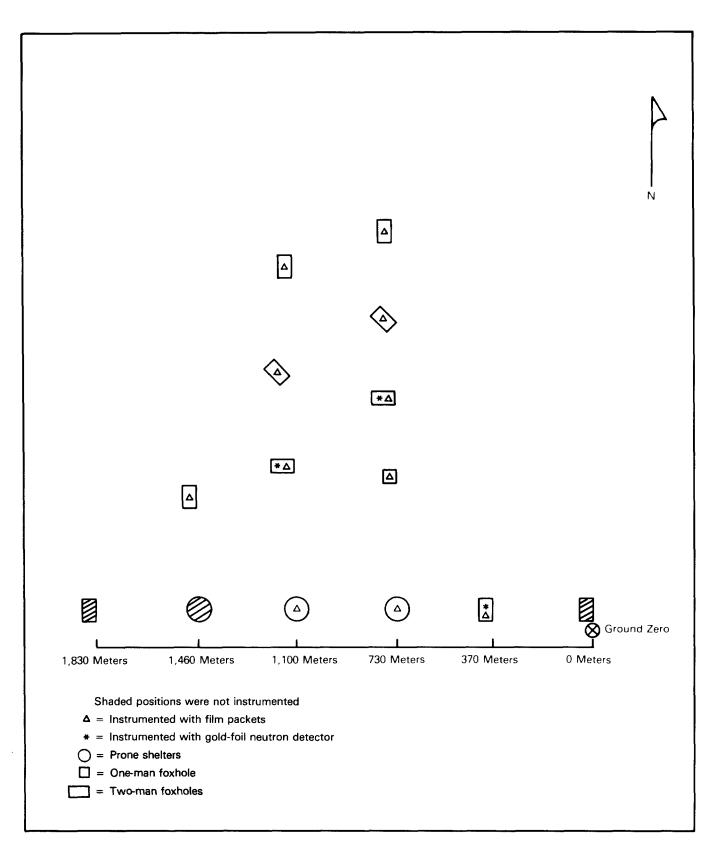


Figure 7-1: FIELD FORTIFICATIONS AT SHOT BAKER

The Thermal Effects Program was conducted by the Office of the Quartermaster General (Army). The objective was to obtain data on the thermal hazard of a nuclear detonation to various materials and finishes (30). Before the detonation, the experiment's one participant placed test panels belonging to the Office of the Quartermaster General, Naval Material Laboratory, and National Bureau of Standards at the following distances from ground zero:

Distance (meters) Agencies 1,100 Quartermaster General 1,460 Quartermaster General, Naval Material Laboratory, National Bureau of Standards Quartermaster General, 1.830 Naval Material Laboratory, National Bureau of Standards 2,290 Quartermaster General, Naval Material Laboratory, National Bureau of Standards Quartermaster General 2,740 Quartermaster General 3,660 Quartermaster General 4,570

The participant retrieved the panels after the area was opened for recovery operations (30).

Analysis of Fireball Growth was conducted by LASL. The objective was to analyze the fireball growth and yield determination by studying film from cameras at photography stations 3.2 kilometers southeast and northeast of ground zero. A special LASL group, consisting of three civilian employees and one Army, one Navy, and one Air Force participant, retrieved film from the photography stations after BAKER and returned it to LASL for analysis (19; 28).

Gamma Radiation Exposure as a Function of Distance was conducted by the Sandia Corporation. To measure gamma radiation at different distances during and immediately following a nuclear detonation, 41 film badges were placed at 90-meter intervals from ground zero along the West Access Road and the South Access Road. One film badge was positioned at ground zero. To measure residual neutron-induced activity, film badges were also placed in lead cylinders with 10-centimeter-thick walls along the West Access Road 270, 550, 820, 1,100, and 1,370 meters from ground To measure the fraction of initial gamma radiation zero. reaching the film badges, the badges were placed in "mousetrap gadgets" (devices designed to shield the film badges from residual radiation) 460, 910, and 1,830 meters from ground zero along the West Access Road (30).

Personnel began recovering film badges within one to two hours after the detonation and finished within five to six hours. Military personnel assisting in the placement and recovery of the film badges included one Navy participant from Field Command, AFSWP; one Navy participant from LASL; and one participant from the Army Corps of Engineers. Three Sandia Corporation employees also took part in the experiment (28; 30; 34).

Specific details regarding personnel activities during this experiment at BAKER have not been documented, but one report states that the Navy participant from Field Command, AFSWP, placed and retrieved film badges 370 and 730 meters from ground zero along the West Access Road (34).

7.2 DEPARTMENT OF DEFENSE PARTICIPATION IN AIR SUPPORT SECTION ACTIVITIES AT SHOT BAKER

The Special Weapons Command and Headquarters, USAF, both with air control centers at Nellis AFB, Nevada, directed air support missions at Shot BAKER. SWC directed and conducted the

airdrop, the emergency aircraft mission, the courier service, and the helicopter support of the aerial surveys conducted by the Radiological Safety Section. SAC conducted the SWC photography mission. Headquarters, USAF, personnel directed the cloud sampling, cloud tracking, and, along with SWC, the aerial surveys. They also coordinated activities associated with the Atomic Energy Detection System. The Air Weather Service provided most of the aircraft and crews for air missions supervised by Headquarters, Air Force. SWC support missions involved eight aircraft and an estimated 122 SWC personnel. Of these personnel, 56 were aircrew and engineering team members and the others were ground crew personnel, radiological safety monitors, air operations control personnel, and administrative staff. Headquarters, USAF, support missions involved ten aircraft and an estimated 114 Air Force personnel, of whom an estimated 47 were aircrew members, while the others were ground crew members, radiological safety monitors, air operations control personnel, and administrative staff (2-4; 13; 25; 38). Table 7-1 identifies the aircraft and the estimated numbers of DOD personnel engaged in air support activities.

7.2.1 Delivery

A B-50 aircraft delivered the BAKER nuclear device. Two other aircraft, a B-50 and a C-47, accompanied the drop aircraft for the purpose of documentary photography and emergency assistance, respectively.

The B-50 drop aircraft, with a crew of 11 from the 4925th Special Weapons Group, left Kirtland AFB at 0105 hours on shotday and flew at an altitude of 14,000 feet to Indian Springs AFB. Upon reaching the Indian Springs area, the aircraft descended to 10,000 feet and proceeded to the north of ground zero. At 0342,

Mission	Type of Aircraft	Number of Aircraft		Staging	timated DOD rsonnel
Airdrop	B-50	1	4925th Special Weapons Group	Kirtland AFB	11
Photog- raphy	B-50	1	SAC	Kirtland AFB	11
Emer- gency	C-47	1	4925th Special Weapons Group	Kirtland AFB	14
Cloud Sampling	B-29	1	374th Recon Squadron (VLR) Weather	Nellis AFB	10
Cloud Tracking	B-29	1	374th Recon Squadron (VLR) Weather	Nellis AFB	11
	B-29	1	374th Kecon Squadron (VLR) Weather	McClellan AFB	11
Aerial Surveying	H-13	1	4925th Special Weapons Group	AEC Control Point	2
	H-19	1	4925th Special Weapons Group	AEC Control Point	3
	C-47	1	Air Weather Service	Nellis AFB	6
	B-17	1	Cambridge Research Laboratory	Nellis AFB	9
Courier Service	B-25	3	4901st Support Wing (Atomic)	Indian Springs AFB	15
AEDS	B-29	5	Air Weather Service	Barksdale AFB, Robins AFB	60
	B-29	*	Air Weather Service	Air Force base in Alaska, Gua Japan, and Sau Arabia	m,

Table 7-1: SUMMARY OF AIR SUPPORT ACTIVITIES, SHOT BAKER

.

*Unknown

the crew began inserting the nuclear capsule into the device, completing this task at 0418. The aircraft then climbed to its bombing height of 19,700 feet. It completed its first practice run at 0447, its second practice run at 0508, and its third run at 0525 hours. At 0530, the bomb-bay doors were opened, and at 0538, the B-50 began its bombing run. At exactly 0552:10 hours, the device was released. The B-50 then returned to Kirtland AFB, arriving at 0751 hours (3-4).

The B-50 documentary photography aircraft, with a crew of 11 from the Strategic Air Command, left Kirtland AFB at 0100, five minutes before the drop aircraft. It accompanied the drop aircraft to the NPG, maintaining an altitude of 16,000 feet. During the practice and bombing runs, the photography aircraft remained five to six kilometers behind and 2,000 feet above the drop aircraft. After completing its photography assignment, it returned to Kirtland AFB, arriving there at 0753 hours (3-4).

The C-47 emergency aircraft, with a crew of four and a disaster team of ten from the 4925th Special Weapons Squadron, left Kirtland AFB at 0107, two minutes after the drop aircraft. It followed the drop aircraft at an altitude of 12,000 feet to the vicinity of Las Vegas, where it descended to 10,000 feet and flew a holding pattern until the drop aircraft had completed its mission. The C-47 then returned to Kirtland AFB, arriving at 0820 hours (3-4).

7.2.2 CLOUD SAMPLING

Cloud sampling was performed in conjunction with two Scientific Tests Section experiments, Radiochemical Results and Fractionation of Cloud Particles by Shearing Winds. To support these experiments, one B-29 cloud sampler, with a crew of ten from the 374th Reconnaissance Squadron (Very Long Range) Weather, left Nellis AFB at 0145. The aircraft penetrated the cloud

several times. It completed its first cloud penetration about two hours after the BAKER detonation and finished its sampling runs in approximately 50 minutes (7; 13; 20; 25; 38).

7.2.3 Cloud Tracking

Two B-29 aircraft flew cloud-tracking missions over and beyond the Nevada Proving Ground. One B-29, with a crew of 11 from the 374th Reconnaissance Squadron (Very Long Range) Weather, left Nellis AFB at 0350 hours to track the cloud and returned to base within 12 hours. A second B-29, also with a crew of 11 from the 374th Reconnaissance Squadron (Very Long Range) Weather, replaced the first B-29, which was starting to run low on fuel. It left from and returned to McClellan AFB (7; 13; 20; 25).

7.2.4 Aerial Surveys

Aerial surveys included monitoring of the area immediately around ground zero by one SWC helicopter. The other SWC aerialsurvey helicopter performed only courier service at BAKER. In addition, a C-47 and a B-17 surveyed both onsite and offsite areas. The C-47 left Nellis AFB at 0750 with a crew of six from the Air Weather Service. The B-17 left Nellis AFB at 0755 hours with a crew of nine from the Air Force Cambridge Research Laboratory (7).

The SWC H-19 helicopter, with a crew of three from the 4925th Special Weapons Group, made two postshot trips to the ground zero area to monitor and to retrieve scientific data. Its first trip began at 0618, when the helicopter left the AEC Control Point. It arrived at the ground zero area at 0625 and returned to the Control Point at 0730 hours. The H-19 began its second survey at 0740 and returned to the Control Point at 0820 hours. In addition, the helicopter went to Indian Springs AFB to deliver data to the courier aircraft. It left the Control Point

at 0946 and reached Indian Springs AFB at 1009. The SWC H-13 aerial-survey helicopter delivered scientific data to the courier aircraft at Indian Springs AFB, leaving the Control Point at 0940 and arriving at the base at 0959 hours. The H-13 had a crew of two from the 4925th Special Weapons Group (4).

7.2.5 Courier Service

After the sampling missions had been completed, three B-25 aircraft left Indian Springs AFB on shot-day to deliver cloud samples, instrumentation, and other results from the scientific experiments to Kirtland AFB for subsequent transport to LASL via commercial contract carrier. While the couriers aboard these aircraft were LASL civilians, the aircrews were from the 4901st Air Support Wing (2-4).

The first B-25, with a crew of five and a LASL courier onboard, left Indian Springs AFB for the Frenchman Flat landing strip at 0645. It reached Frenchman Flat at 0706, picked up scientific samples, instrumentation, and data, and left Frenchman Flat at 0709 for Kirtland AFB, arriving at 0919 hours (3-4).

The second B-25, carrying a crew of five and a LASL courier, left Indian Springs AFB for the Frenchman Flat landing strip at 0705. It reached Frenchman Flat at 0721, picked up scientific samples and materials, and left Frenchman Flat at 0803 for Kirtland AFB, arriving there at 1008 hours (3-4).

The third B-25, with a crew of five and a LASL courier onboard, left Indian Springs AFB for Nellis AFB at 1021 and arrived at 1040. After receiving cloud samples from personnel of Headquarters, USAF, it left for Kirtland AFB at 1134, arriving at 1331 hours (3-4).

7.3 RADIATION PROTECTION AT SHOT BAKER

The information available for Shot BAKER includes the results of onsite and offsite radiological monitoring and decontamination procedures.

Monitoring

The initial survey monitoring team entered the test area shortly after the detonation. The team took radiation readings initially at 1,600-meter intervals and radioed the results to the Control Point. About 3,200 meters from ground zero, the team began reporting the readings at 460-meter intervals. After gamma radiation intensities of 0.01 R/h were found 1,350 meters from ground zero, the team began reporting its findings at 90-meter intervals and continued this to ground zero. Readings of 1.0 R/h were encountered about 300 meters from ground zero and a reading of 16.0 R/h was registered near ground zero (16). Figure 7-2 shows a reconstructed isointensity map based on this initial survey.

An aerial survey helicopter with another monitoring team entered the test area about one hour after the detonation. Gamma intensity at the camera station 3.2 kilometers southeast of ground zero was measured at background levels. The helicopter then circled ground zero at a height of 100 feet. The radiation intensity through the floor of the helicopter reached a maximum of 8.0 R/h (30). The helicopter monitoring team next took readings at the generator house, over three kilometers south of ground zero, and found gamma intensities of 0.015 R/h.

Offsite monitoring was conducted by the same survey teams stationed offsite to monitor the previous shot, ABLE. Communications were poor between these teams and the cloud-tracking aircraft that was supposed to direct them to areas over which the Shot BAKER cloud passed. Therefore, the teams did not monitor offsite areas extensively. Through a limited survey, however, they found no gamma intensities exceeding 0.0002 R/h (16; 34).

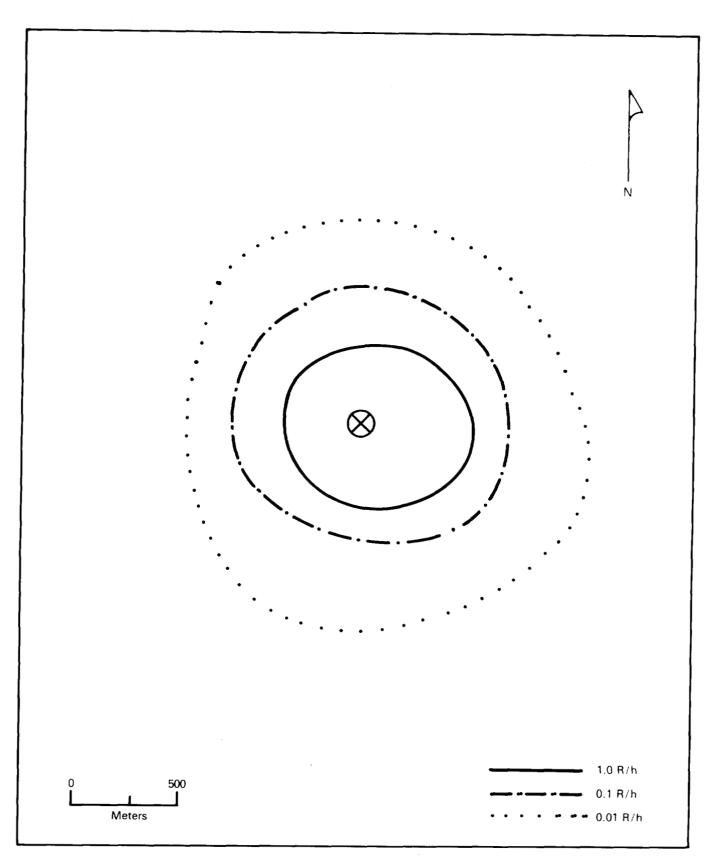


Figure 7-2: RECONSTRUCTED ISOINTENSITY MAP OF BAKER, ONE HOUR AFTER DETONATION

Two aircraft, a C-47 and a B-17, conducted offsite aerial surveys out to about 320 kilometers from ground zero. Neither aircraft encountered radiation intensities above background levels (16).

Decontamination

Onsite personnel were monitored at the decontamination center about 30 meters from the Control Point. Radiological safety teams reported that no radioactive contamination remained on individuals after they had showered and changed into fresh clothing. Working at the same center, the personnel decontaminating vehicles reported gamma intensities of 0.03 R/h at certain locations, particularly on running boards, tires, and mudguards. They found that other contaminated areas on the vehicles had much lower intensities. In all cases, they reduced the radioactivity to below 0.007 R/h by vacuuming and washing the vehicles with detergent and water (16).

The B-29 sampler aircraft was decontaminated at Nellis AFB. The average gamma intensity registered on this aircraft after landing was 0.16 R/h. Decontamination personnel reduced the intensity to 0.02 R/h with two washings, but the radiation was still too high. After they washed the aircraft a third time, the gamma intensity was reduced to an acceptable level of 0.01 R/h. The washing effluent was allowed to run down the ramp into the desert sand. This procedure removed about 93 percent of the radiation on the aircraft (31; 38).

SHOT EASY SYNOPSIS

AEC TEST SERIES:RANGERDOD EXERCISE:NoneDATE/TIME:1 February 1951, 0547 hoursYIELD:1 kilotonHEIGHT OF BURST:1,080 feet above ground

- Purpose of Test: To test nuclear device designs proposed for Operation GREENHOUSE.
- DOD Objective: To collect data on the effects of gamma and thermal radiation from a nuclear detonation.
- Weather: At shot-time, the temperature at the surface was -11.5° C, the relative humidity was 89 percent, and the atmospheric pressure was 13.33 psi. The wind was two knots from the north at the surface and at the height of burst, increasing to ten knots from the north-northeast at 5,000 feet, 26 knots from the north-northwest at 10,000 feet, and 39 knots from the north-northwest at 12,500 feet.
- Radiation Data: One hour after the detonation, onsite induced activity greater than 0.01 R/h was confined to an area 500 meters from ground zero. A maximum radiation intensity of 0.55 R/h was detected at ground zero. Radiation readings of 0.005 R/h were measured 900 meters from ground zero.
- Participants: Special Weapons Command; Headquarters, USAF; Army Corps of Engineers; Air Weather Service; Office of the Quartermaster General, Army; Office of the Surgeon General, Army; Strategic Air Command; Air Training Command; Air Research and Development Command; Air Force Cambridge Research Laboratory; Santa Fe Operations Office; Los Alamos Scientific Laboratory; Sandia Corporation; EG&G; Atomic Energy Commission.

CHAPTER 8

SHOT EASY

Shot EASY, the third nuclear test of Operation RANGER, was detonated on 1 February 1951 at 0547 hours Pacific Standard Time in Frenchman Flat at UTM coordinates 923758. EASY, a developmental device designed by the Los Alamos Scientific Laboratory, was airdropped from a B-50 aircraft flying at a height of 19,700 feet above ground. The device, which detonated 1,080 feet above the terrain, had a yield of one kiloton (15; 17).

At shot-time, the temperature at the surface was -11.5 degrees Celsius. Winds were two knots from the north at the surface and at the height of burst. They were ten knots from the north-northeast at 5,000 feet, 26 knots from the north-northwest at 10,000 feet, and 39 knots from the north-northwest at 12,500 feet. The top of the Shot EASY cloud reached an altitude of 12,500 feet and moved southeast from the point of detonation. There was no detectable offsite fallout (17).

The Scientific Tests Section fielded eight experiments at Shot EASY. Twelve DOD participants took part in these experiments. An estimated 246 Air Force personnel engaged in air support activities. The Radiological Safety Section, part of the AEC Test Group, included the following personnel: one civilian and four officers from the Army Corps of Engineers, two officers from the Army Medical Corps, one Army officer and one Air Force enlisted man from LASL, and one officer whose service affiliation is unknown. Eighty-six Air Force participants were involved in communications security for the Security Group and in Weather Support for the Meteorology Section, discussed in chapter 3. Military and civilian officals took part in a program for observers, also discussed in chapter 3 (19; 28; 30).

8.1 DEPARTMENT OF DEFENSE PARTICIPATION IN SCIENTIFIC TESTS SECTION ACTIVITIES AT SHOT EASY

Department of Defense personnel took part in eight of the 16 scientific experiments conducted by the Scientific Tests Section at Shot EASY. This section details DOD participation in five of these experiments: Protection Afforded by Field Fortifications against Gamma Radiation from an Air-burst Atomic Bomb. Thermal Effects Program, Thermal and Ionizing Radiation Measurements. Analysis of Fireball Growth at RANGER, and Gamma Radiation Exposure as a Function of Distance. Two of the remaining three experiments, Radiochemical Results and Fractionation of Cloud Particles by Shearing Winds, were primarily LASL projects. The cloud-sampling aircraft discussed in section 8.2, Air Support Activities, provided support for these experiments. The final experiment, Atmospheric Conditions and Their Effects on Atomic Clouds at the Nevada Test Site, was conducted by the Air Weather Service after the series to analyze weather data collected for EASY and the other RANGER shots. Chapter 3 includes information common to all of these experiments.

Protection Afforded by Field Fortifications against Gamma Radiation from an Air-burst Atomic Bomb was conducted by the Army Chemical Center to determine the degree of shielding afforded against gamma radiation emitted by a nuclear airburst. The afternoon before the shot, two participants from the Army Chemical Center and one from the Army Corps of Engineers placed film packets in 11 of 14 fortifications. They also placed a LASL neutron detector in one of the foxholes and an ion chamber in one of the prone shelters. Figure 8-1 shows the instrumented fortifications. In addition, the three men placed four film packets at ground positions 370, 730, 1,100 and 1,460 meters west After the area was opened for reentry, the three of ground zero. personnel retrieved the film packets, completing recovery operations by 0900 hours on shot-day (30).




Figure 8-1: FIELD FORTIFICATIONS AT SHOT EASY

The film was then sent for analysis to the Army Chemical Center in Maryland.

The Thermal Effects Program was conducted by the Office of the Quartermaster General (Army). The objective was to obtain data on the thermal hazard of a nuclear detonation to various materials and finishes. Before the detonation, the experiment's one participant placed test panels belonging to the Office of the Quartermaster General and Naval Radiological Defense Laboratory 720 and 1,080 meters from ground zero. He recovered the materials after the area was opened for reentry (30).

Thermal and Ionizing Radiation Measurements was conducted by a civilian under contract to the Office of the Surgeon General (Army). The objective was to determine the intensity and quality of the initial gamma radiation from a nuclear bomb at distances where the combined effects of thermal and ionizing radiation energy may have serious biological consequences. Before the detonation, the participant placed six ion chambers on the ground 1,260 meters from ground zero and a seventh ion chamber in a prone shelter 730 meters from ground zero. He later retrieved the ion chambers (30).

Analysis of Fireball Growth at Shot EASY was conducted by LASL to analyze the fireball growth and yield determination by studying film from cameras at photography stations 3.2 kilometers southeast and northeast of ground zero. A special LASL group, consisting of three civilian employees and one Army, one Navy, and one Air Force participant, retrieved film from the photography stations after Shot EASY and returned it to LASL for analysis (19; 28).

Gamma Radiation Exposure as a Function of Distance was conducted by the Sandia Corporation. To measure gamma radiation at different distances during and immediately following a nuclear

detonation, 41 film badges were placed at 90-meter intervals from ground zero along the West Access Road and the South Access Road. One film badge was positioned at ground zero. To measure neutron-induced activity, film badges were also placed in lead cylinders with ten-centimeter-thick walls along the West Access Road 270, 550, 820, 1,100, and 1,370 meters from ground zero. To measure the fraction of initial gamma radiation reaching the film badges, the badges were placed in "mousetrap gadgets" (devices designed to shield the film badges from residual radiation) 460, 910, and 1,830 meters from ground zero along the West Access Road (30).

Personnel began recovering film badges within one to two hours after the detonation and finished within five to six hours. Military personnel assisting in the placement and recovery of the film badges included one Navy participant from Field Command, AFSWP; one Navy participant from LASL; and one participant from the Army Corps of Engineers. Three Sandia Corporation employees also took part in the experiment (28; 30; 34).

Specific details regarding personnel activities during this experiment have not been documented, but one report states that the Navy participant from Field Command, AFSWP, placed and retrieved film badges 370 and 730 meters from ground zero along the West Access Road (34).

8.2 DEPARTMENT OF DEFENSE PARTICIPATION IN AIR SUPPORT SECTION ACTIVITIES AT SHOT EASY

The Special Weapons Command and Headquarters, USAF, both with air control centers at Nellis AFB, directed air support missions at Shot EASY. SWC directed and conducted the airdrop, the emergency aircraft mission, the courier service, and the helicopter support of the aerial surveys conducted by the Radiological Safety Section. SAC conducted the SWC photography mission. Headquarters, USAF, personnel supervised the cloud sampling, cloud tracking, and, along with SWC, the aerial surveys. They also coordinated activities associated with the Atomic Energy Detection System. The Air Weather Service provided most of the aircraft and crews for air missions supervised by Headquarters, USAF.

SWC support missions involved eight aircraft and an estimated 122 SWC personnel. Of these individuals, 56 were air crew and emergency team personnel, while the others were ground crew personnel, radiological safety monitors, air operations control personnel, and administrative staff. Headquarters, USAF, support missions involved 11 aircraft and an estimated 124 Air Force personnel. Of these personnel, an estimated 57 were aircraft crew members, while the others were ground crew personnel, radiological safety monitors, air operations control personnel, and administrative staff (2-4; 13; 25; 38). Table 8-1 identifies the aircraft and the estimated numbers of DOD personnel engaged in air support activities.

8.2.1 Delivery

A B-50 aircraft delivered the EASY nuclear device. Two other aircraft, a B-50 and a C-47, accompanied the drop aircraft for the purpose of documentary photography and emergency assistance, respectively.

The B-50 drop aircraft, with a crew of 11 from the 4925th Special Weapons Group, left Kirtland AFB at 0116 hours on shotday and flew at an altitude of 14,000 feet to Indian Springs AFB. Upon reaching the Indian Springs area, the aircraft descended to 10,000 feet and proceeded to the north of ground zero. At 0357, the crew began inserting the nuclear capsule into the device, completing this task at 0430. The aircraft then climbed to its bombing height of 19,700 feet for two practice runs. At 0515,

Mission	Type of Aircraft	Number of Aircraft	Unit of Origin	Staging	timated DOD ersonnel
Airdrop	B-50	1	4925th Special Weapons Group	Kirtland AFB	11
Photog- raphy	B-50	1	SAC	Kirtland AFB	11
Emer- gency	C-47	1	4925th Special Weapons Group	Kirtland AFB	14
Cloud Sampling	B-29	2	374th Recon Squadron (VLR) Weather	Nellis AFB	20
Cloud Tracking	B-29	1	374th Recon Squadron (VLR) Weather	Nellis AFB	11
	B-29	1	374th Recon Squadron (VLR) Weather	McClellan AFB	11
Aerial Surveying	H-13	1	4925th Special Weapons Group	AEC Control Point	2
	H-19	1	4925th Special Weapons Group	AEC Control Point	3
	C-47	1	Air Weather Service	Nellis AFB	6
	B-17	1	Cambridge Research Laboratory	Nellis AFB	9
Courier Service	B-25	3	4901st Support Wing (Atomic)	Indian Springs AFB	15
AEDS	B-29	5	Air Weather Service	Barksdale AFB, Robins AFB	60
	B-29	*	Air Weather Service	Air Force base in Alaska, Gua Japan, and Sau Arabia	m,

Table 8-1: SUMMARY OF AIR SUPPORT ACTIVITIES, SHOT EASY

*Unknown

the B-50 began its bombing run. At exactly 0546:02 hours, the device was released. The B-50 then returned to Kirtland AFB, arriving at 0751 (3-4).

The B-50 documentary photography aircraft, with a crew of 11 from the Strategic Air Command, left Kirtland AFB at 0122, six minutes after the drop aircraft. It accompanied the drop aircraft to the NPG, maintaining an altitude of 16,000 feet. During the practice and bombing runs, the photography aircraft remained five to six kilometers behind and 2,000 feet above the drop aircraft. After completing its photography assignment, it returned to Kirtland AFB, arriving there at 0753 hours (3-4).

The C-47 emergency aircraft, with a crew of four and a disaster team of ten from the 4925th Special Weapons Squadron, left Kirtland AFB at 0120, four minutes after the drop aircraft. It followed the drop aircraft at an altitude of 12,000 feet to the vicinity of Las Vegas, where it descended to 10,000 feet and flew a holding pattern there until the drop aircraft had completed its mission at the NPG. The C-47 then returned to Kirtland AFB, arriving at 0820 hours (3-4).

8.2.2 Cloud Sampling

Cloud sampling was performed in conjunction with two Scientific Tests Section experiments, Radiochemical Results and Fractionation of Cloud Particles by Shearing Winds. To support these experiments, two B-29 cloud samplers, each with a crew of ten from the 374th Reconnaissance Squadron (Very Long Range) Weather, left Nellis AFB at 0245 hours. Each aircraft penetrated the cloud several times. The first aircraft completed its cloud penetration about two hours after the detonation, finishing its sampling runs in approximately 50 minutes. The second aircraft made passes through the cloud for approximately one hour to obtain its samples (8; 13; 20; 25; 38).

8.2.3 Cloud Tracking

Two B-29 aircraft flew cloud-tracking missions over and beyond the Nevada Proving Ground. One B-29, with a crew of 11 from the 374th Reconnaissance Squadron (Very Long Range) Weather, left Nellis AFB at 0245 hours to track the cloud. A second B-29, also with a crew of 11 from the 374th Reconnaissance Squadron (Very Long Range) Weather, left from McClellan AFB approximately 12 hours later to replace the first B-29, which was running low on fuel (8; 13; 20; 25).

8.2.4 Aerial Surveys

Aerial survey aircraft included two SWC helicopters that monitored the area immediately around ground zero. In addition, a C-47 and a B-17 surveyed both onsite and offsite areas. The C-47, with a crew of six from the Air Weather Service, left Nellis AFB at 0750 hours. The B-17, with a crew of nine from the Air Force Cambridge Research Laboratory, left Nellis AFB at 0755 (8).

The SWC H-19 helicopter, with a crew of three from the 4925th Special Weapons Group, made two postshot trips to the ground zero area to monitor radiation intensities and to retrieve scientific instrumentation. On its first trip, the helicopter left the AEC Control Point at 0603 and returned at 0625 hours. The helicopter began its second trip to the ground zero area at 0635 and returned to the Control Point at 0724. At 0907, it left for Indian Springs AFB carrying scientific data for the B-25 courier aircraft. It arrived there at 0928 hours (4).

The other SWC helicopter, an H-13 with a crew of two from the 4925th Special Weapons Group, performed one aerial survey. It left the Control Point at 0630, arrived in the ground zero area at 0738, and returned to the Control Point at 0848. It also delivered scientific data to the courier aircraft at Indian

Springs AFB, leaving the Control Point at 0849 and arriving at the base at 0910 hours (4).

8.2.5 Courier Service

After the sampling missions had been completed, three B-25 aircraft left Indian Springs AFB on shot-day to deliver cloud samples, instrumentation, and other results from the scientific experiments to Kirtland AFB for subsequent transport to LASL via a commercial contract carrier. While the couriers aboard these aircraft were LASL civilians, the aircrews were from the 4901st Air Support Wing (2-4).

The first B-25 courier aircraft, with a crew of five and a LASL courier onboard, left Indian Springs AFB for the Frenchman Flat landing strip at 0623. It reached Frenchman Flat at 0639, picked up scientific samples, instrumentation, and data, and left Frenchman Flat at 0655 for Kirtland AFB, arriving at 0910 hours (3-4).

The second B-25, with a crew of five and a LASL courier, left Indian Springs AFB for the Frenchman Flat landing strip at 0635. It reached Frenchman Flat at 0651, picked up scientific samples and materials, and left Frenchman Flat at 0733 for Kirtland AFB, arriving there at 0941 hours (3-4).

The third B-25, carrying a crew of five and a LASL courier, left Indian Springs AFB for Nellis AFB at 1008 and arrived there at 1142. After receiving cloud samples from Headquarters, USAF, personnel, it left for Kirtland AFB at 1215 hours, arriving at 1410 hours (3-4).

8.3 RADIATION PROTECTION AT SHOT EASY

The information available for Shot EASY includes the results of onsite and offsite radiological monitoring and decontamination procedures.

Monitoring

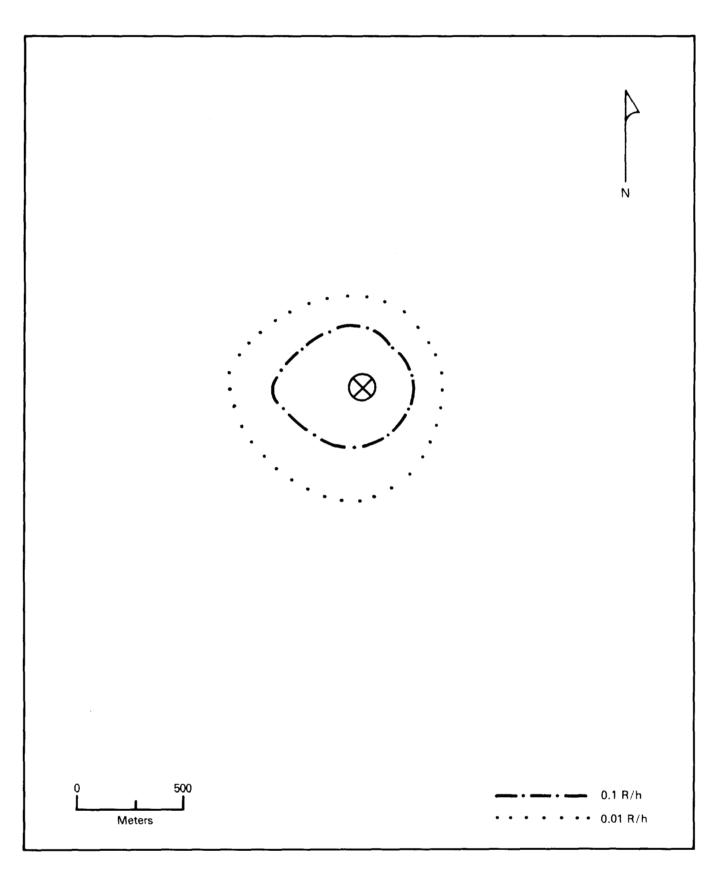
The initial survey monitoring team entered the test area immediately after the detonation. Monitors detected radiation intensities of about 0.005 R/h approximately 900 meters from ground zero. They measured 0.35 R/h 180 meters from ground zero and a maximum of 0.55 R/h at ground zero. Monitors resurveyed the area twice, once about three hours and 30 minutes after the initial survey and again approximately nine hours after the first survey. They took 15 to 20 minutes to complete each survey (16). Figure 8-2 shows a reconstructed isointensity map based on the initial survey (17).

Offsite monitoring was conducted by the same survey teams that monitored the radiation intensities for previous shots. These teams did not conduct extensive offsite surveys because of poor communication links with the surveillance aircraft. However, limited surveys did not detect radiation levels above background levels in offsite areas (16).

Decontamination

Onsite personnel were monitored at the decontamination center about 30 meters from the Control Point. Decontamination personnel reported that no radiation remained on individuals after they had showered and changed into fresh clothing (16).

Vehicles were also decontaminated at the same location. Decontamination personnel found gamma intensities of 0.03 R/h at certain locations on the vehicles, primarily the running boards,



||

Figure 8-2: RECONSTRUCTED ISOINTENSITY MAP OF EASY, ONE HOUR AFTER DETONATION

floorboards, tires, and mudguards. In all cases, vacuuming and washing reduced the radioactivity to less than 0.007 R/h (16).

The two B-29 sampling aircraft were decontaminated at Nellis AFB. Decontamination personnel detected an average gamma intensity on each aircraft of 0.15 and 0.18 R/h. Repeated washings reduced these levels to 0.01 and 0.02 R/h, respectively. The washing effluent was allowed to run off the ramp into the desert sand. This procedure removed over 90 percent of the radiation on the aircraft (31; 38).

SHOT BAKER-2 SYNOPSIS

AEC TEST SERIES:RANGERDOD EXERCISE:NoneDATE/TIME:2 February 1951, 0549 hoursYIELD:8 kilotonsHEIGHT OF BURST:1,100 feet above ground

- Purpose of Test: To test nuclear device designs proposed for Operation GREENHOUSE.
- DOD Objective: To collect data on the effects of gamma and thermal radiation from a nuclear detonation.
- Weather: At shot-time, the temperature at the surface was -9.2° C, the relative humidity was 79 percent, and the atmospheric pressure was 12.8 psi. The surface winds were calm. Winds were 22 knots from the west-southwest at 10,000 feet and 45 knots from the northwest at 20,000 feet.
- Radiation Data: About one hour after the detonation, onsite induced activity greater than 0.5 R/h was confined to an area 450 meters from ground zero. Lesser intensities, ranging from 0.5 R/h to 0.0004 R/h, were confined to an area 950 to 3,600 meters from ground zero.
- Participants: Special Weapons Command; Headquarters, USAF; Army Corps of Engineers; Air Weather Service; Office of the Quartermaster General, Army; Office of the Surgeon General, Army; Strategic Air Command; Air Training Command; Air Research and Development Command; Air Force Cambridge Research Laboratory; Santa Fe Operations Office; Los Alamos Scientific Laboratory; Sandia Corporation; EG&G; Atomic Energy Commission.

CHAPTER 9

SHOT BAKER-2

Shot BAKER-2, the fourth nuclear test of Operation RANGER, was detonated on 2 February 1951 at 0549 hours Pacific Standard Time in Frenchman Flat at UTM coordinates 923758. BAKER-2, a developmental device designed by the Los Alamos Scientific Laboratory, was airdropped from a B-50 aircraft flying at a height of 19,700 feet above the ground. The device, which detonated 1,100 feet above the terrain, had a yield of eight kilotons (15).

At shot-time, the temperature at the surface was -9.2 degrees Celsius, and the winds at the surface were calm. Winds were 22 knots from the west-southwest at 10,000 feet and 45 knots from the northwest at 20,000 feet. The top of the Shot BAKER-2 cloud reached an altitude of 28,000 feet and moved east-southeast from the point of detonation. Fallout occurred to the southeast (15; 17).

The Scientific Tests Section fielded eight experiments at the shot. Twelve DOD participants took part in these experiments. An estimated 226 Air Force personnel engaged in air support for BAKER-2. The Radiological Safety Section included the following personnel: one civilian and four officers from the Army Corps of Engineers, two officers from the Army Medical Corps, one Army officer and one Air Force enlisted man from LASL, and one officer whose service affiliation is unknown. Another 86 Air Force participants were involved in communications security for the Security Group and in weather support for the Meteorology Section, discussed in chapter 3. Military and civilian officals took part in a program for observers, also discussed in chapter 3 (19; 28; 30).

9.1 DEPARTMENT OF DEFENSE PARTICIPATION IN SCIENTIFIC TESTS SECTION ACTIVITIES AT SHOT BAKER-2

Department of Defense personnel took part in eight of the 16 scientific experiments conducted by the Scientific Tests Section at Shot BAKER-2. This section details DOD participation in five of these experiments: Protection Afforded by Field Fortifications against Gamma Radiation from an Air-burst Atomic Bomb, Thermal Effects Program, Thermal and Ionizing Radiation Measurements, Analysis of Fireball Growth at RANGER, and Gamma Radiation Exposure as a Function of Distance. Two of the remaining three experiments, Radiochemical Results and Fractionation of Cloud Particles by Shearing Winds, were primarily LASL projects. The cloud-sampling aircraft discussed in section 9.2, Air Support Activities, provided support for these experiments. The final experiment, Atmospheric Conditions and Their Effects on Atomic Clouds at the Nevada Test Site, was conducted by the Air Weather Service after the series to analyze weather data collected for BAKER-2 and the other RANGER shots. Chapter 3 includes information common to all of these experiments.

Protection Afforded by Field Fortifications against Gamma Radiation from an Air-burst Atomic Bomb was conducted by the Army Chemical Center to determine the shielding afforded against gamma radiation emitted by a nuclear airburst. The afternoon before the shot, two participants from the Army Chemical Center and one from the Army Corps of Engineers placed film packets in five fortifications. In addition, they placed ion chambers at three locations. Figure 9-1 indicates the instrumented positions. These personnel retrieved the film packets, completing recovery by 0859 hours (30).

The Thermal Effects Program was conducted by the Office of the Quartermaster General (Army). The objective was to obtain data on the thermal hazard of a nuclear detonation to various materials and finishes (30).




Figure 9-1: FIELD FORTIFICATIONS AT SHOT BAKER-2

Before the detonation, the experiment's one participant placed test materials belonging to the Office of the Quartermaster General, the Naval Material Laboratory, Naval Radiological Defense Laboratory, and the National Bureau of Standards in and near foxholes used in the gamma radiation experiment. The materials were at the following distances from ground zero:

Distance (meters)	Agencies
680	Quartermaster General
1,100	Quartermaster General, Naval Material Laboratory, Naval Radiological Defense Laboratory, National Bureau of Standards
1,830	Quartermaster General, Naval Material Laboratory, Naval Radiological Defense Laboratory, National Bureau of Standards

The participant retrieved the materials after the area was opened for reentry (30).

Thermal and Ionizing Radiation Measurements was conducted by a civilian under contract to the Office of the Surgeon General (Army). The objectives were to (30):

- Determine the intensity and quality of the initial gamma radiation from the nuclear detonation at distances where the combined effects of thermal and ionizing injury could have serious biological consequences
- Determine the time rate of delivery of thermal dosage from the nuclear detonation.

For the first objective, the participant placed ion chambers in one foxhole 1,460 meters northwest of ground zero and in prone shelters 1,100 meters west of ground zero. To gather data for the second objective, he placed a turntable coated with heatsensitive paper 1,830 meters northwest of ground zero. Sometime after the detonation, the participant retrieved the ion chambers and the turntable (30).

Analysis of Fireball Growth was conducted by LASL to analyze the fireball growth and yield determination by studying film from cameras at photography stations 3.2 kilometers southeast and northeast of ground zero. A special LASL group, consisting of three civilian employees and one Army, one Navy, and one Air Force participant, retrieved film from the photography stations after BAKER-2 and returned it to LASL for analysis (19; 28).

Gamma Radiation Exposure as a Function of Distance was conducted by the Sandia Corporation. To measure gamma radiation at different distances during and immediately following a nuclear detonation, 41 film badges were placed at 90-meter intervals from ground zero along the West Access Road and the South Access Road. One film badge was positioned at ground zero. To measure neutroninduced activity, film badges were also placed in lead cylinders with ten-centimeter-thick walls along the West Access Road 270, 550, 820, 1,100, and 1,370 meters from ground zero. To measure the fraction of initial gamma radiation reaching the film badges, the badges were placed in "mousetrap gadgets" (devices designed to shield the film badges from residual radiation) 460, 910, and 1,830 meters from ground zero along the West Access Road (30).

Personnel began recovering film badges within one to two hours after the detonation and finished within five to six hours. Military personnel assisting in the placement and recovery of the film badges included one Navy participant from Field Command, AFSWP; one Navy participant from LASL; and one participant from the Army Corps of Engineers. Three Sandia Corporation employees also took part in the experiment (28; 30; 34).

Specific details regarding personnel activities during this experiment have not been documented, but one report states that the Navy participant from Field Command, AFSWP, placed and retrieved film badges 370 and 730 meters from ground zero along the West Access Road (34).

9.2 DEPARTMENT OF DEFENSE PARTICIPATION IN AIR SUPPORT SECTION ACTIVITIES AT SHOT BAKER-2

The Special Weapons Command and Headquarters, USAF, both with air control centers at Nellis AFB, directed air support missions at Shot BAKER-2. SWC directed and conducted the airdrop, the emergency aircraft mission, the courier service, and the helicopter support of the aerial surveys conducted by the Radiological Safety Section. Personnel from Headquarters, USAF, supervised the cloud sampling, cloud tracking, and, along with SWC, the aerial surveys. They also coordinated activities associated with the Atomic Energy Detection System. The Air Weather Service provided most of the aircraft and crews for air missions supervised by Headquarters, USAF.

SWC support missions involved seven aircraft and an estimated 112 SWC personnel. Of these individuals, 45 were aircrew and emergency team personnel, while the others were ground crew personnel, radiological safety monitors, air operations control personnel, and administrative staff. Headquarters, USAF, support missions involved ten aircraft and an estimated 114 Air Force personnel. Of these personnel, an estimated 47 were aircrew members, while the others were ground crew personnel, radiological safety monitors, air operations control personnel, and administrative staff (2-4; 13; 25; 38). Table 9-1 identifies the aircraft and the estimated numbers of DOD personnel engaged in air support activities.

Mission	Type of Aircraft	Number of Aircraft	Unit of Origin	Staging Base	Estimated DOD Personnel
Airdrop	B-50	1	4925th Special Weapons Group	Kirtland AFE	3 11
Emer- gency	C-47	1	4925th Special Weapons Group	Kirtland AFE	3 14
Cloud Sampling	B-29	1	374th Recon Squadron (VLR) Weather	Nellis AFB	10
Cloud Tracking	B-29	1	374th Recon Squadron (VLR) Weather	Nellis AFB	11
	B-29	1	374th Recon Squadron (VLR) Weather	McClellan AF	FB 11
Aerial Surveying	H-13	1	4925th Special Weapons Group	AEC Control Point	2
	H-19	1	4925th Special Weapons Group	AEC Control Point	3
	C-47	1	Air Weather Service	Nellis AFB	6
	B-17	1	Cambridge Research Laboratory	Nellis AFB	9
Courier Service	B-25	3	4901st Support Wing (Atomic)	Indian Sprir AFB	ngs 15
AEDS	B-29	5	Air Weather Service	Barksdale AF Robins AFB	7В, 60
	B-29	*	Air Weather Service	Air Force bases * in Alaska, Guam, Japan, and Saudi Arabia	

Table 9-1: SUMMARY OF AIR SUPPORT ACTIVITIES, SHOT BAKER-2

*Unknown

9.2.1 Delivery

A B-50 aircraft delivered the BAKER-2 nuclear device. A C-47 accompanied the B-50 to provide emergency assistance.

The drop aircraft, with a crew of 11 from the 4925th Special Weapons Group, left Kirtland AFB at 0122 hours on shot-day and flew at an altitude of 14,000 feet to Indian Springs AFB. Upon reaching the Indian Springs area, the aircraft descended to 10,000 feet and proceeded to the north of ground zero area. At 0340, the crew began inserting the nuclear capsule into the device, completing this task at 0408. The aircraft then climbed to its bombing height of 19,700 feet. It completed its first practice run at 0437, its second practice run at 0456, and its third at 0519. At 0524, the crew opened the bomb-bay doors, and at 0532, the B-50 began its bomb run. At exactly 0548:01 hours, the device was released. The B-50 then returned to Kirtland AFB, arriving at 0745 hours (3-4).

The B-50 documentary photography aircraft originally scheduled for the shot did not fly because of fuel leaks. The C-47 emergency aircraft, with a crew of four and a disaster team of ten from the 4925th Special Weapons Squadron, left Kirtland AFB at 0123, one minute after the drop aircraft. It followed the drop aircraft at an altitude of 12,000 feet to the vicinity of Las Vegas, where it descended to 10,000 feet and flew a holding pattern there until the drop aircraft had completed its mission. The C-47 returned to Kirtland AFB at 0831 hours (3-4).

9.2.2 Cloud Sampling

Cloud sampling was performed in conjunction with two Scientific Tests Section experiments, Radiochemical Results and Fractionation of Cloud Particles by Shearing Winds. To support these experiments, one B-29 cloud sampler, with a crew of ten from the 374th Reconnaissance Squadron (Very Long Range) Weather, left Nellis AFB at 0245. The aircraft penetrated the cloud several times. It completed its first cloud penetration two hours after the BAKER-2 detonation and finished its sampling runs in approximately 50 minutes (9; 13; 20; 25; 38).

9.2.3 Cloud Tracking

Two B-29 aircraft flew cloud-tracking missions over and beyond the Nevada Proving Ground. One B-29, with a crew of 11 from the 374th Reconnaissance Squadron (Very Long Range) Weather, left Nellis AFB at 0350 hours to track the cloud and returned to base within 12 hours. A second B-29, also with a crew of 11 from the 374th Reconnaissance Squadron (Very Long Range) Weather, replaced the first B-29, which was starting to run low on fuel. The second B-29 left from and returned to McClellan AFB (9; 13; 20; 25).

9.2.4 Aerial Surveys

Aerial surveys included two missions flown by SWC helicopters that monitored the area immediately around ground zero. In addition, a C-47 and a B-17 surveyed both onsite and offsite areas. The C-47, with a crew of six from the Air Weather Service, left Nellis AFB at 0750 hours. The B-17, with a crew of nine from the Air Force Cambridge Research Laboratory, left Nellis AFB at 0755 (9).

The SWC H-19 helicopter, with a crew of three from the 4925th Special Weapons Group, made two postshot trips to the ground zero area to monitor the area and to retrieve scientific data. On its first trip, the helicopter left the AEC Control Point at 0610 and returned at 0652. The helicopter began its second trip to the ground zero area at 0801 and returned to the

Control Point at 0824. At 0928, it left the Control Point for Indian Springs AFB carrying scientific data for the B-25 courier aircraft; it arrived at 0940 hours (4; 24).

The other SWC helicopter, an H-13, with a crew of two from the 4925th Special Weapons Group, left the AEC Control Point at 0716 hours for the generator shack 3.2 kilometers due south of ground zero on the South Access Road. The helicopter returned to the Control Point at 0739. At 0840 hours, the H-13 flew back to the generator shack and then returned to the Control Point at 0901. The purpose of both trips was to monitor the retrieval of scientific data (4).

9.2.5 Courier Service

After the sampling missions had been completed, three B-25 aircraft left Indian Springs AFB on shot-day to deliver cloud samples, instrumentation, and other results of the scientific experiments to Kirtland AFB for subsequent transport to LASL via a commercial contract carrier. The couriers aboard these aircraft were LASL civilians, while the aircrews were from the 4901st Air Support Wing (2-4).

The first B-25, with a crew of five and a LASL courier onboard, left Indian Springs AFB for the Frenchman Flat landing strip at 0619 hours. It reached Frenchman Flat at 0630, picked up scientific samples, instrumentation, and data, and left Frenchman Flat at 0646 for Kirtland AFB, arriving at 0856 hours (3-4).

The second B-25, carrying a crew of five and a LASL courier, left Indian Springs AFB for the Frenchman Flat landing strip at 0630 hours. It reached Frenchman Flat at 0645, picked up scientific samples and materials, and left for Kirtland AFB at 1100, arriving at 1258 (3-4).

The third B-25, with a crew of five and a LASL courier, left Indian Springs AFB for Nellis AFB at 0955 hours and arrived there at 1015. After receiving cloud samples from Headquarters, USAF, personnel, it left for Kirtland AFB at 1100, arriving at 1258 hours (3-4).

9.3 RADIATION PROTECTION AT SHOT BAKER-2

The information available for Shot BAKER-2 includes the results of onsite and offsite monitoring and decontamination procedures.

Monitoring

The initial survey monitoring team entered the test area about 45 minutes after the detonation. Monitors first encountered a gamma radiation intensity of 0.0004 R/h about 3,600 meters west of ground zero. At 900 meters from ground zero, the radiation level increased to 0.011 R/h. Monitors detected radiation intensities of 0.5 R/h 450 meters from ground zero. They found a maximum intensity of 16.0 R/h at ground zero about 75 minutes after the detonation (16). Figure 9-2 shows a reconstructed isointensity map based on this initial survey (17).

A second monitoring team surveyed the same area eight hours after completion of the initial survey. The maximum gamma radiation intensity encountered at that time was 7.0 R/h at ground zero. Monitors found intensities of 0.12 R/h and 0.008 R/h at distances of 450 and 900 meters west of ground zero, respectively (16).

Several other surveys of the test area were made the day after the detonation. The maximum radiation intensity encountered during these surveys was 3.7 R/h at ground zero, 33 hours after the detonation. Surveys conducted 50 hours after the detonation measured the highest gamma intensity, 0.42 R/h, at

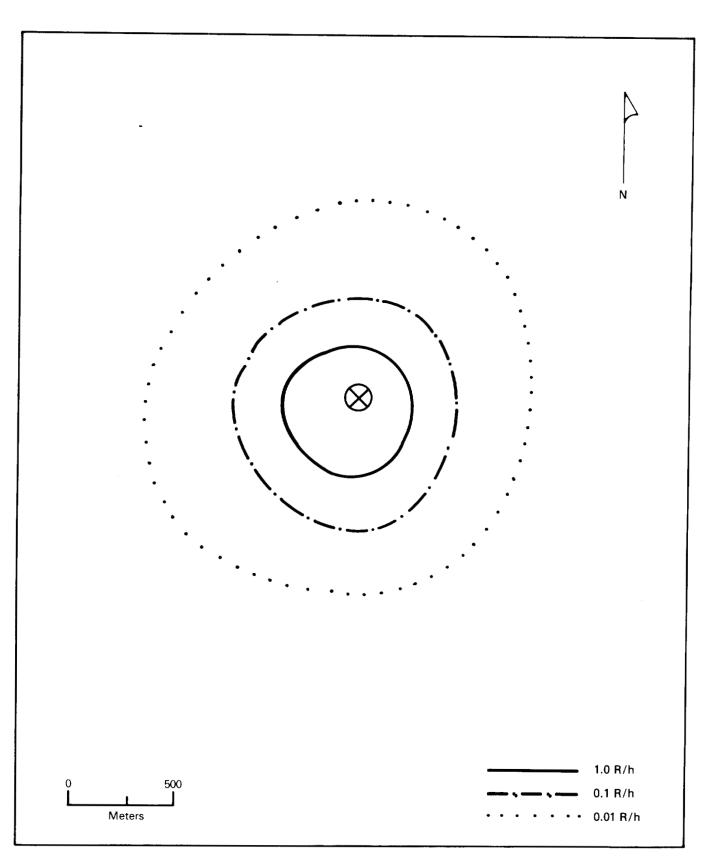


Figure 9-2: RECONSTRUCTED ISOINTENSITY MAP OF BAKER-2, ONE HOUR AFTER DETONATION

ground zero. About 60 hours after the detonation, the radiation intensity at ground zero had decreased to 0.3 R/h (16).

Offsite monitoring was conducted by the same survey teams that monitored the previous RANGER shots. These teams found a maximum gamma radiation intensity of 0.008 R/h at the 9,000-foot level in the Spring Mountains southeast of ground zero. The BAKER-2 cloud had drifted toward these mountains. Monitoring teams in all other areas reported gamma radiation intensities of no greater than 0.0002 R/h (16).

Two aircraft, a C-47 from the Air Weather Service and a B-17 from the Air Force Cambridge Research Laboratory, conducted offsite aerial surveys up to about 320 kilometers from ground zero. These aircraft encountered no gamma radiation levels above the background level (34).

Decontamination

Onsite personnel were monitored at the decontamination center about 30 meters from the Control Point. Decontamination personnel reported that no radioactive contamination remained on individuals after they had showered and changed into fresh clothing.

Vehicles were also decontaminated at the center near the Control Point. Decontamination personnel found that the areas most contaminated were the running boards, floorboards, tires, and mudguards. The highest intensity encountered at any of these places was 0.03 R/h. In all cases, vacuuming and washing reduced the radioactivity to less than 0.007 R/h (16).

The B-29 sampling aircraft was decontaminated at Nellis AFB. The average gamma intensity registered on this aircraft was 0.15 R/h. This was reduced to an acceptable level of 0.01 R/h after

two washings, and the aircraft was released for further service. The washing effluent was allowed to run off the ramp into the desert sand. The decontamination procedure removed about 93 percent of the radiation on the aircraft (31; 38).

SHOT FOX SYNOPSIS

AEC TEST SERIES:RANGERDOD EXERCISE:NoneDATE/TIME:6 February 1951, 0547 hoursYIELD:22 kilotonsHEIGHT OF BURST:1,435 feet above ground

- Purpose of Test: To test nuclear device designs proposed for Operation GREENHOUSE.
- DOD Objective: To collect data on the effects of gamma and thermal radiation from a nuclear detonation.
- Weather: At shot time, the temperature at the surface was -2.0° C, the relative humidity was 85 percent, and the atmospheric pressure was 13.2 psi. Surface winds were light and variable one hour and 45 minutes before the shot, the only time for which wind data are available. Winds were 27 knots from the northwest at 10,000 feet and 45 knots from the westnorthwest at 30,000 feet.
- Radiation Data: One hour after the detonation, onsite induced activity greater than 0.16 R/h was confined to an area 900 meters from ground zero. The maximum radiation intensity, 15.5 R/h, was detected at ground zero. Lower activity, ranging from 0.16 R/h to 0.0003 R/h, was found in an area 900 to 2,300 meters from ground zero.
- Participants: Special Weapons Command; Headquarters, USAF; Army Corps of Engineers; Air Weather Service; Office of the Quartermaster General, Army; Office of the Surgeon General, Army; Strategic Air Command; Air Training Command; Air Research and Development Command; Air Force Cambridge Research Laboratory; Santa Fe Operations Office; Los Alamos Scientific Laboratory; Sandia Corporation; EG&G; Atomic Energy Commission.

CHAPTER 10

SHOT FOX

Shot FOX, the fifth and final nuclear test of Operation RANGER, was detonated on 6 February 1951 at 0547 hours Pacific Standard Time in Frenchman Flat at UTM coordinates 923758. A developmental device designed by the Los Alamos Scientific Laboratory, FOX was airdropped from a B-50 aircraft flying 29,700 feet above the ground. The device was detonated 1,435 feet above the terrain. FOX had a yield of 22 kilotons, which made it the largest RANGER shot (15; 17). FOX was the only RANGER device not detonated on its scheduled date, 5 February 1951. The postponement was caused by an oil leak in the drop aircraft (27).

At shot-time, the temperature was -2.0 degrees Celsius at the surface. One hour and 45 minutes before the detonation, the only time for which wind data are available, surface winds were light and variable. Winds were 27 knots from the northwest at 10,000 feet, 48 knots from the west-northwest at 20,000 feet, and 45 knots from the west-northwest at 30,000 feet. The top of the Shot FOX cloud reached an altitude of 43,000 feet and moved southeast from the point of detonation. Light fallout occurred to the southeast (17).

The Scientific Tests Section fielded eight experiments at Shot FOX. Twelve DOD participants took part in these experiments. An estimated 246 Air Force personnel engaged in air support for FOX. The Radiological Safety Section included the following personnel: one civilian and four officers from the Army Corps of Engineers, two officers from the Army Medical Corps, one Army officer and one enlisted man from LASL, and one officer whose service affiliation is unknown. Another 86 Air Force participants were involved in communications security for

the Security Group, discussed in chapter 3. Military and civilian officials took part in a program for observers, also discussed in chapter 3 (19; 28; 30).

10.1 DEPARTMENT OF DEFENSE PARTICIPATION IN SCIENTIFIC TESTS SECTION ACTIVITIES AT SHOT FOX

Department of Defense personnel took part in eight of the 16 scientific experiments conducted by the Scientific Tests Section at Shot FOX. This section details DOD participation in five of these experiments: Protection Afforded by Field Fortifications against Gamma Radiation from an Air-burst Atomic Bomb, Thermal Effects Program, Thermal and Ionizing Radiation Measurements, Analysis of Fireball Growth at RANGER, and Gamma Radiation Exposure as a Function of Distance. Two of the remaining three experiments, Radiochemical Results and Fractionation of Cloud Particles by Shearing Winds, were primarily LASL projects. Thecloud-sampling aircraft, discussed in section 10.2, Air Support Activities, provided support for the experiments. The final experiment, Atmospheric Conditions and Their Effects on Atomic Clouds at the Nevada Test Site, was conducted by the Air Weather Service after the series to analyze weather data collected during Operation RANGER. Chapter 3 includes a discussion of this experiment, as well as information common to the other experiments.

Protection Afforded by Field Fortifications against Gamma Radiation from an Air-burst Atomic Bomb was conducted by the Army Chemical Center to determine the shielding afforded by foxholes against gamma radiation emitted by a nuclear airburst. Two days before the shot, two participants from the Army Chemical Center and one from the Army Corps of Engineers placed film packets in five of 14 fortifications. An ion chamber was placed in one foxhole and one prone shelter. Figure 10-1 indicates the instrumented foxholes. Personnel retrieved the film packets, completing recovery by 0922 hours (30).

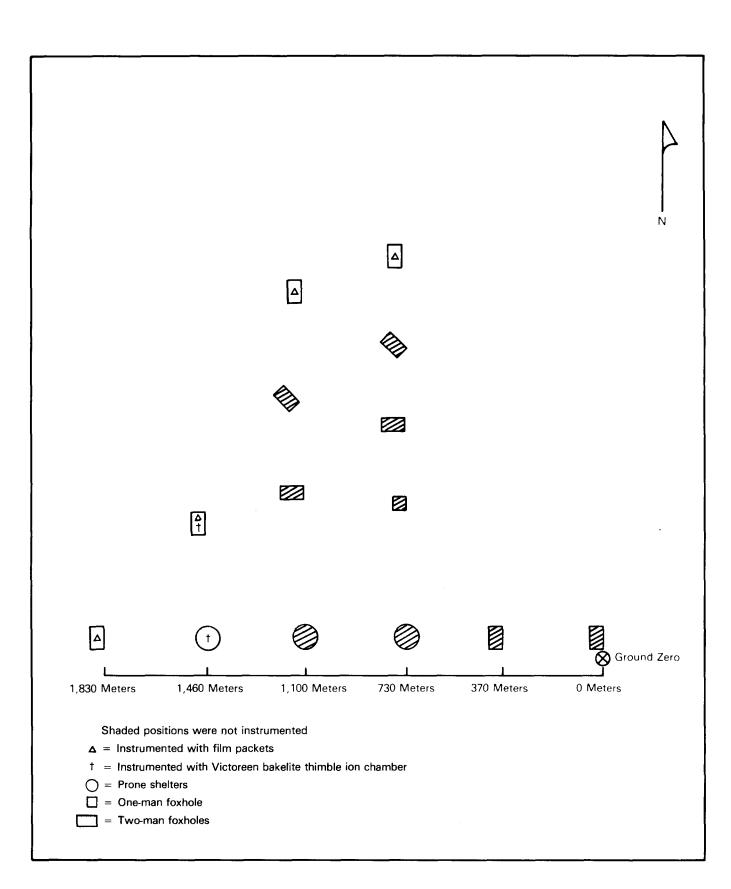


Figure 10-1: FIELD FORTIFICATIONS AT SHOT FOX

The Thermal Effects Program was conducted by one participant from the Office of the Quartermaster General (Army). The objective was to obtain data on the thermal hazard of a nuclear detonation to various materials and finishes. Before the detonation, the participant placed test panels from the Office of the Quartermaster General, Naval Material Laboratory, and National Bureau of Standards at the following distances from ground zero:

Distance (meters)

Agencies

2,100	National Bureau of Standards			
2,290	National Bureau of Standards			
2,740	Quartermaster General, Naval Material Laboratory, National Bureau of Standards			
3,200	Quartermaster General, Naval Material Laboratory, National Bureau of Standards			
3,660	Quartermaster General, Naval Material Laboratory, National Bureau of Standards			
4,120	Quartermaster General, Naval Material Laboratory			
4,570	Quartermaster General			

He also placed panels in the foxholes. In addition, he placed one film badge and three washer-shaped devices mounted with heatsensitive material at three locations 1,100, 1,460, and 1,800 meters from ground zero. He recovered the test materials after the initial radiation survey was completed (30).

Thermal and Ionizing Radiation Measurements was conducted by a civilian under contract to the Office of the Surgeon General (Army). The objectives were to (30):

• Determine the intensity and quality of the initial gamma radiation from the nuclear detonation at distances where the combined

effects of thermal and ionizing energy could have serious biological consequences

• Determine the time rate of delivery of thermal radiation from the nuclear detonation.

For the first objective, the participant placed one ion chamber in each of the two fortifications located 1,460 meters west of ground zero. He also placed five other ion chambers at ground level 2,100 meters west of ground zero. To collect data for the second objective, the participant placed a turntable coated with heat-sensitive paper 2,740 meters northwest of ground zero. He retrieved the ion chambers and the turntable after the completion of the initial radiation survey (30).

Analysis of Fireball Growth was conducted by LASL. The objective was to analyze the fireball growth and yield determination by studying film from cameras at photography stations 3.2 kilometers southeast and northeast of ground zero. A special LASL group, consisting of three civilian employees and one Army, one Navy, and one Air force participant, retrieved film from the photography stations after FOX and returned it to LASL for analysis (19; 28).

Gamma Radiation Exposure as a Function of Distance was conducted by the Sandia Corporation. To measure gamma radiation at different distances during and immediately following a nuclear detonation, 41 film badges were placed at 90-meter intervals from ground zero along the West Access Road and the South Access Road. One film badge was positioned at ground zero. To measure neutron-induced activity, film badges were also placed in lead cylinders with ten-centimeter-thick walls along the West Access Road 270, 550, 820, 1,100, and 1,370 meters from ground zero. То measure the fraction of initial gamma radiation reaching the film badges, the badges were placed in "mousetrap gadgets" (devices designed to shield the film badges from residual radiation) 460, 910, and 1,830 meters from ground zero along the West Access Road (30).

Personnel began recovering film badges one to two hours after the detonation. Except for six film badges located within 180 meters of ground zero that could not be recovered, all badges were recovered within five to six hours. Military personnel assisting in the placement and recovery of the film badges included one Navy participant from Field Command, AFSWP; one Navy participant from LASL; and one participant from the Army Corps of Engineers. Three Sandia Corporation employees also took part in the experiment (28; 30; 34).

Specific details regarding personnel activities during this experiment at Shot FOX have not been documented, but one report states that the Navy participant from Field Command, AFSWP, placed and retrieved film badges 370 and 730 meters from ground zero along the West Access Road (34).

10.2 DEPARTMENT OF DEFENSE PARTICIPATION IN AIR SUPPORT SECTION ACTIVITIES AT SHOT FOX

The Special Weapons Command and Headquarters, USAF, both with air control centers at Nellis AFB, directed air support missions at Shot FOX. SWC directed and conducted the airdrop, the emergency aircraft mission, the courier service, and the helicopter support of the aerial surveys conducted by the Radiological Safety Section. SAC conducted the SWC photography mission. Headquarters, USAF, personnel supervised the cloud sampling, cloud tracking, and, along with SWC, the aerial surveys. They also coordinated activities associated with the Atomic Energy Detection System. The Air Weather Service provided most of the aircraft and crews for air missions supervised by Headquarters, USAF.

SWC support missions involved eight aircraft and an estimated 122 SWC personnel, 56 of whom were aircrew and emergency

team personnel. The others were ground crew personnel, radiological safety monitors, air operations control personnel, and administrative staff. Headquarters, USAF, support missions involved 11 aircraft and an estimated 124 Air Force personnel. Of these personnel, an estimated 57 were aircraft crew members, while the others were ground crew members, radiological safety monitors, air operations control personnel, and administrative staff (2-4; 13; 25; 38). Table 10-1 identifies the aircraft and the estimated numbers of DOD personnel engaged in air support activities.

10.2.1 Delivery

A B-50 aircraft delivered the FOX nuclear device. Two other aircraft, a B-50 and a C-47, accompanied the B-50 for the purpose of documentary photography and emergency aid, respectively.

The B-50 drop aircraft, with a crew of 11 from the 4925th Special Weapons Group, left Kirtland AFB at 0045 hours on shotday and flew at an altitude of 14,000 feet to Indian Springs AFB. Upon reaching the Indian Springs area, the aircraft descended to 10,000 feet and proceeded to the north of ground zero. At 0319, the crew began inserting the nuclear capsule into the device, completing this task at 0349. The aircraft then climbed to its bombing height of 29,700 feet for two practice runs. At 0437, the B-50 bomb-bay doors were opened, and at 0529 hours, the B-50 began its bombing run. At exactly 0546:17 hours, the device was released, approximately one minute later than scheduled. The B-50 then returned to Kirtland AFB, arriving at 0750 (3-4).

The B-50 documentary photography aircraft, with a crew of 11 from the Strategic Air Command, left Kirtland AFB at 0039, six minutes before the drop aircraft. It accompanied the drop aircraft to the NPG, maintaining an altitude of 16,000 feet.

Mission	Type of Aircraft	Number of Aircraft	Unit of Origin	Staging	stimated DOD ersonnel
Airdrop	B-50	1	4925th Special Weapons Group	Kirtland AFB	11
Photog- raphy	B-50	1	SAC	Kirtland AFB	11
Emer- gency	C-47	1	4925th Special Weapons Group	Kirtland AFB	14
Cloud Sampling	B-29	2	374th Recon Squadron (VLR) Weather	Nellis AFB	20
Cloud Tracking	B-29	1	374th Recon Squadron (VLR) Weather	Nellis AFB	11
	B-29	1	374th Recon Squadron (VLR) Weather	McClellan AFB	11
Aerial Surveying	H-13	1	4925th Special Weapons Group	AEC Control Point	2
	H-19	1	4925th Special Weapons Group	AEC Control Point	3
	C-47	1	Air Weather Service	Nellis AFB	6
	B-17	1	Cambridge Research Laboratory	Nellis AFB	9
Courier Service	B-25	3	4901st Support Wing (Atomic)	Indian Spring AFB	s 15
AEDS	B-29	5	Air Weather Service	Barksdale AFB Robins AFB	, 60
	B-29	*	Air Weather Service	Air Force bas in Alaska, Gu Japan, and Sa Arabia	am,

Table 10-1: SUMMARY OF AIR SUPPORT ACTIVITIES, SHOT FOX

*Unknown

During the practice and bombing runs, the photography aircraft remained five to six kilometers behind and 2,000 feet above the drop aircraft. After completing its photography assignment, it returned to Kirtland AFB, arriving there at 0745 hours (3-4). $\left\{ \right\}$

The C-47 emergency aircraft, with a crew of four and a disaster team of ten from the 4925th Special Weapons Squadron, left Kirtland AFB at 0046, one minute after the drop aircraft. Its mission was to assist the drop aircraft in case of emergency. It followed the drop aircraft at an altitude of 12,000 feet to the vicinity of Las Vegas, where it descended to 10,000 feet and flew a holding pattern there until the drop aircraft had completed its mission at the NPG. The C-47 then returned to Kirtland AFB, arriving at 0826 hours (3-4).

10.2.2 Cloud Sampling

Cloud sampling was performed in conjunction with two Scientific Tests Section experiments, Radiochemical Results and Fractionation of Cloud Particles by Shearing Winds. To support these experiments, two B-29 cloud samplers, each with a crew of ten from the 374th Reconnaissance Squadron (Very Long Range) Weather, left Nellis AFB at 0245 and 0250 hours, respectively. Each aircraft penetrated the cloud several times. The first aircraft completed its initial cloud penetration two hours after the detonation and finished its sampling runs in approximately 50 minutes. The second aircraft made sampling passes through the cloud for about one hour (10; 13; 20; 25; 38).

10.2.3 Cloud Tracking

Two B-29 aircraft flew cloud-tracking missions over and beyond the Nevada Proving Ground. One B-29, with a crew of 11 from the 374th Reconnaissance Squadron (Very Long Range) Weather, left Nellis AFB at 0245 to track the cloud. Approximately 12

hours later, a second B-29, also with a crew of 11 from the 374th Reconnaissance Squadron (Very Long Range) Weather, left McClellan AFB to replace the first B-29, which was starting to run low on fuel (10; 13; 20; 25).

10.2.4 Aerial Surveys

Survey aircraft included two SWC helicopters, an H-19 that monitored the area immediately around ground zero and an H-13 that delivered scientific data to courier aircraft. In addition, a C-47 and a B-17 surveyed both onsite and offsite areas. The C-47, with a crew of six from the Air Weather Service, left Nellis AFB at 0750 hours. The B-17, with a crew of nine from the Air Force Cambridge Research Laboratory, left Nellis AFB at 0755 hours (10).

The SWC H-19 helicopter, with a crew of three from the 4925th Special Weapons Group, made two postshot trips to the ground zero area to monitor the area and to retrieve scientific data. On its first trip to the ground zero area, the helicopter left the Control Point at 0625 and returned at 0725 hours. Ιt began its second trip at 0925 and returned to the Control Point At 1031 hours, this helicopter left for Indian Springs at 0938. AFB carrying scientific data for the B-25 courier aircraft. Ιt arrived there at 1049 hours. The SWC H-13 helicopter delivered scientific data to the courier aircraft at Indian Springs AFB, leaving the Control Point at 0829 hours and arriving at the base at 0845. The H-13 had a crew of two from the 4925th Special Weapons Group (4).

10.2.5 Courier Service

After the sampling missions had been completed, three B-25 aircraft left Indian Springs AFB on shot-day to deliver cloud samples, instrumentation, and other results from the scientific

experiments to Kirtland AFB for subsequent transport to LASL via commercial contract carrier. The couriers aboard these aircraft were LASL civilians, while the aircrews were from the 4901st Air Support Wing (2-4).

The first B-25, with a crew of five and a LASL courier, left Indian Springs AFB for the Frenchman Flat landing strip at 0623 hours. It reached Frenchman Flat at 0647, picked up scientific samples, instrumentation, and data, and left Frenchman Flat at 0729 for Kirtland AFB, arriving at 0940 hours (3-4).

The second B-25, with a crew of five and a LASL courier onboard, remained at Indian Springs AFB. At 0850, it received scientific data from the H-13 helicopter. Five minutes later, at 0855, the B-25 left Indian Springs for Kirtland AFB, arriving at 1044 hours (3-4).

The third B-25, carrying a crew of five and a LASL courier, left Indian Springs AFB for Nellis AFB at 1058 hours and arrived there at 1117. After receiving cloud samples from Headquarters, USAF, personnel, it left at 1201 and arrived at Kirtland AFB at 1359 hours (3-4).

10.3 RADIATION PROTECTION AT SHOT FOX

The information available for Shot FOX includes the results of onsite and offsite radiological monitoring and decontamination procedures.

Monitoring

The initial survey monitoring team entered the test area about 30 minutes after the detonation. Their survey took about 30 minutes to complete. Monitors detected a gamma radiation intensity of 0.0003 R/h about 2,100 meters from ground zero. At 900 meters from ground zero, they measured an intensity of 0.16

R/h. The monitors encountered radiation intensities of 1.1 R/h at 370 meters and 8.0 R/h at 200 meters from ground zero. A maximum intensity of 15.5 R/h was registered near ground zero (16). Figure 10-2 shows a reconstructed isointensity map based on this initial survey (17).

A second monitoring team surveyed the same area seven hours after the initial survey was completed. The maximum gamma intensity they encountered was 5.2 R/h, registered near ground zero. They detected intensities of 2.60 R/h and 0.05 R/h at distances of 300 and 760 meters, respectively, from ground zero (16).

Several other surveys of the shot area were made the day after the detonation. The maximum radiation intensity measured during these surveys was 3.2 R/h, registered near ground zero, 27 hours after the detonation. Surveys conducted about 50 hours after the detonation found a maximum radiation level of 0.32 R/h near ground zero (16).

Offsite monitoring was conducted by the same survey teams stationed offsite to monitor the previous RANGER shots. These teams found the maximum gamma radiation intensity in the area of Charleston Mountain, about 60 kilometers southeast of ground zero. During the morning, the maximum gamma intensity was 0.014 R/h. Two hours later, this reading had decreased to 0.0007 R/h. Monitoring teams in all other offsite areas reported gamma radiation intensities no greater than 0.0002 R/h (16; 34).

Two aircraft, a C-47 and a B-17, conducted offsite aerial surveys out to about 320 kilometers from ground zero. These aircraft detected no gamma radiation levels above background level (16).

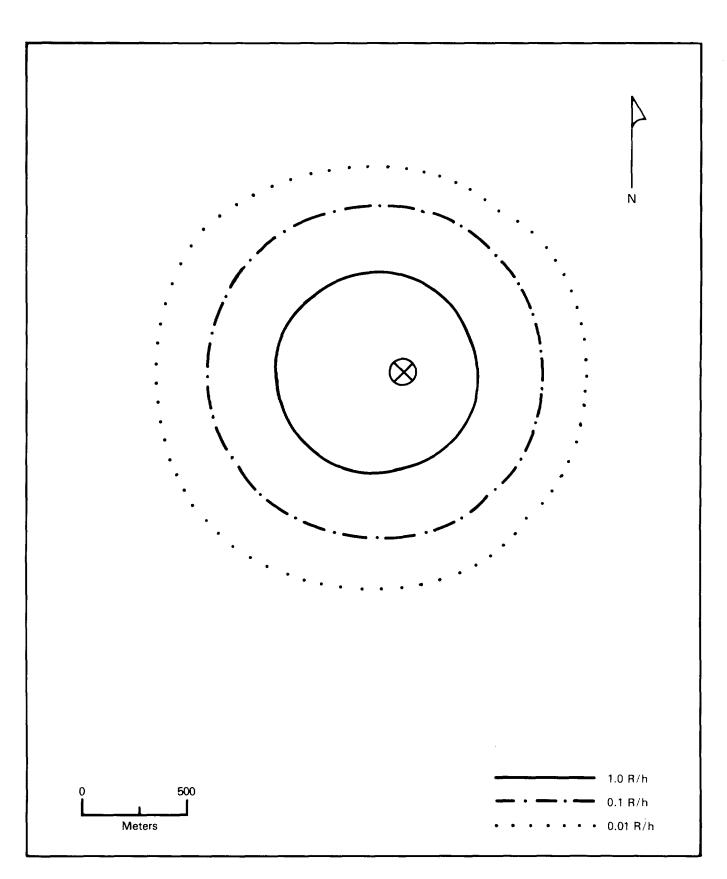


Figure 10-2: RECONSTRUCTED ISOINTENSITY MAP OF FOX, ONE HOUR AFTER DETONATION

Decontamination

Onsite personnel were monitored at the decontamination center about 30 meters from the Control Point. Decontamination personnel reported that no radioactive contamination remained on individuals after they had showered and changed into fresh clothing (34).

Vehicles were also decontaminated at the center near the Control Point. Decontamination personnel found that the areas most contaminated were the running boards, floorboards, tires, and mudguards. The highest intensity encountered at any of these places was 0.03 R/h. In all cases, vacuuming and washing reduced the radioactivity to less than 0.007 R/h (34).

The two B-29 sampling aircraft were decontaminated at Nellis AFB. The average gamma intensity registered on each aircraft, upon landing, was 0.17 R/h and 0.05 R/h. Two washings reduced these levels to 0.01 R/h and 0.007 R/h, respectively. The washing effluent was allowed to run off the ramp into the desert sand. The decontamination procedure removed about 90 percent of the radiation on the aircraft (31; 38).

RANGER VOLUME REFERENCE LIST

The following list of references represents only those documents cited in the RANGER volume. When a WT document is followed by an EX, the latest version has been cited.

.

AVAILABILITY INFORMATION

An availability statement has been included at the end of the reference citation for those readers who wish to read or obtain copies of source documents. Availability statements were correct at the time the bibliography was prepared. It is anticipated that many of the documents marked unavailable may become available during the declassification review process. The Coordination and Information Center (CIC) and the National Technical Information Service (NTIS) will be provided future DNA-WT documents bearing an EX after the report number.

Source documents bearing an availability statement of CIC may be reviewed at the following address:

Department of Energy Coordination and Information Center (Operated by Reynolds Electrical & Engineering Co., Inc.) ATTN: Mr. Richard V. Nutley 2753 S. Highland P.O. Box 14100 Las Vegas, Nevada 89114 Proceeding Content of Content Phone: (702) 734-3194 FTS: 598-3194

Source documents bearing an availability statement of NTIS may be purchased from the National Technical Information Service. When ordering by mail or phone, please include both the price code and the NTIS number. The price code appears in parentheses before the NTIS order number.

National Technical Inf	ormation	Service	
5285 Port Royal Road		Phone:	(703) 487-4650
Springfield, Virginia	22161		(Sales Office)

Additional ordering information or assistance may be obtained by writing to the NTIS, Attention: Customer Service, or by calling (703) 487-4660.

RANGER REFERENCES

- 1 79th Congress of the United States, 2nd Session. Public Law 585: Atomic Energy Act of 1946. Washington, D. C.: GPO. August 1946. 24 Pages.
- 2. 4901st Support Wing (Atomic). "Narrative Report on 'Operation RANGER' Parts I and II." Air Force, Special Weapons Command. Kirtland AFB, NM.: AFSWC. 15 February 1951. 35 Pages.**
- 3. 4925th Special Weapons Group. "Operation RANGER." USAF, Special Weapons Command. Kirtland AFB, NM.: AFSWC. 16 October 1951. 40 Pages. Secret/RD.***
- 4. 4925th Special Weapons Group. "Operations Report Project RANGER." Air Force Special Weapons Command. Kirtland AFB, NM.: AFSWC. 12 February 1951. 45 Pages. Secret/RD.***
- 5. Air Force Radiological Health Laboratory. Air Force ADP Project: REECo Source Documents, 1945-1962 (RANGER). Wright Patterson AFB, OH.: USAF, RHL. 1967.****
- 6. Air Force Special Weapons Command. Operation Order No. 1, Annex 3, Tab A. Kirtland AFB, NM.: AFSWC. 26 January 1951. 1 Page.**
- 7. Air Force Special Weapons Command. Operation Order No. 2, Annex 3, Tab A. Kirtland AFB, NM.: AFSWC. 27 January 1951. 1 Page.**
- 8. Air Force Special Weapons Command. Operation Order No. 3, Annex 3, Tab A. Kirtland AFB, NM.: AFSWC. 2 February 1951. 1 Page.**
- 9. Air Force Special Weapons Command. Operation Order No. 4, Annex 3, Tab A. Kirtland AFB, NM.: AFSWC. 1 February 1951. 1 Page.**

*Available from NTIS; order number appears before the asterisk. **Available at CIC. ***Not available, see Availability Information page.

****Requests subject to Privacy Act restrictions.

10. Air Force Special Weapons Command. Operation Order No. 5, Annex 3, Tab A. Kirtland AFB, NM.: AFSWC. 6 February 1951. 1 Page.**

11

- 11. Atomic Energy Commission. [AEC Minutes for Meetings #513, 515, 541, 543, 549, 551, 553, 564, 565, 566, 578, 576, 583, 584, 615, 623]. AEC. Washington, D.C.: AEC. 1951. 50 Pages.**
- 12. Clark, J. C. Operation RANGER Series. Vol. 1: "Report of the Deputy Test Director." Washington, D.C.: DNA. WT-206-EX. October 1979. 71 Pages. (A04) AD/A995 073.*/**
- 13. Cody, J. J., Lt. Col., USAF. Memorandum for Col. W. B. Reed, Chief, Operations Division, Subject: Preliminary Narrative Report on AFOAT-1 Participation in Operation RANGER. Air Force, Office of Atomic Energy. Washington, D.C. 12 February 1951. 8 Pages.**
- 14. Defense Nuclear Agency. "Personnel Exposed to Radiation from Atmospheric Nuclear Tests (File C)." Computer Magnetic Tape: RANGER. Washington, D.C.: DNA. February 1982. HDNA 60903.****
- 15. Department of Energy, Office of Public Affairs; Los Alamos Scientific Laboratory; Lawrence Livermore Laboratory; Sandia Laboratories. "Announced United States Nuclear Tests, July 1945 through 1979." [Mercury, NV.]: Nevada Operations Office. NVO-209. January 1980. 38 Pages.
- 16. Felt, Gaelen; Russell, D. H.; Denning, O. V.; et al. <u>Operation RANGER Series</u>. Vol. 5: "Program <u>Reports--Operational.</u>" Los Alamos Scientific Laboratory. Oak Ridge, TN.: AEC, Technical Information Service. WT-204. July 1952. 104 Pages***.
- 17. General Electric Company TEMPO. <u>Compilation of Local</u> <u>Fallout Data from Test Detonations 1945-1962</u>. Volume <u>1: "Continental U.S. Tests." Washington, D.C.:</u> DNA-1251-1-EX. 1979. 619 Pages. (A99) AD/A079 309*

*Available from NTIS; order number appears before the asterisk. **Available at CIC.

***Not available, see Availability Information page.

****Requests subject to Privacy Act restrictions.

- 18. Greene, W.; Minge, W.; Yost, M. <u>History of the AFSWC for 1</u> <u>January - 30 June 1957</u>, Volume 1: "Narrative," <u>Kirtland, AFB, NM.: AFSWC.</u> December 1957. 319 Pages, K242-01-K2823.***
- 19. Grier, H. E.; Houghton, R. A.; Ogle, W. E.; et al. Operation RANGER Series. Vol. 3: "Program Reports --Weapons Development." Los Alamos Scientific Laboratory. Washington, D.C.: DNA. WT-203--EX. February 1980. 183 Pages. (A09) AD/A995 101.*/**
- 20. Headquarters, 374th Reconnaissance Squadron (VLR) Weather. Historical Supplement of 374th Reconnaissance Squadron (VLR) Weather. Air Force. McClellan AFB, CA.: Hqs. 374th Recon. Squadron. 1951. 17 Pages.**
- 21. Headquarters, 374th Reconnaissance Squadron (VLR) Weather. Special Orders, Number 8: Personnel Movement Orders. Air Force. McClellan AFB, CA.: Hqs., 374th Recon. Squadron. 17 January 1951. 2 Pages.**
- 22. Headquarters, Nellis Air Force Base. Extract from Special Order No. 20. Air Force. Air Training Command. Las Vegas, NV.: Nellis AFB. 24 January 1951. 2 Pages.**
- 23. Headquarters, Sacramento Air Materiel Area. Extract from Special Order No. 12. Air Force. Logistics Command. McClellan AFB, CA. Sacramento AMA. 16 January 1951. 1 Page.**
- 24. [Military Effects Test Group.] Helicopter Runs; LITTLE JOE THREE--[BAKER-2]. AEC. [Las Vegas, NV.: Test Director.] 2 February 1951. 2 Pages.**
- 25. Reed, W. B., Col., USAF, Chief Operations Division. Memorandum for: Headquarters USAF, Subject: Preliminary Report on Participation in Operation RANGER, w/incl. Headquarters USAF, Ops Div. Washington, DC. 12 February 1951. 29 Pages.***
- 26. Reines, Frederick. "Discussion of Radiological Hazards Associated with a Continental Test Site for Atomic Bombs." Meeting Notes, 1 Aug. 1950. Los Alamos Scientific Laboratory. Los Alamos, NM.: UCLA; LASL. 1 September 1950. 26 Pages**

*Available from NTIS; order number appears before the asterisk. **Available at CIC.

***Not available, see Availability Information page.
****Requests subject to Privacy Act restrictions.

27. Reines, Frederick. Operation RANGER Series. Vol. 2: "Handbook for Operation RANGER and a Summary of Test Results." Los Alamos Scientific Laboratory. Washington D.C.: DNA. WT-202-EX. February 1980. 105 Pages. (A06) AD/A995 032.*/**

- 28. Reynolds Electrical & Engineering Co., Inc. Exposures of Personnel Film Badges from the Nevada Tests, Operation RANGER. Microfilm. Mercury, NV. March 1951.****
- 29. Russell, D. H., Maj., USAF. "Weather Support: Program RANGER." Headquarters, 2059th Air Weather Wing. Tinker AFB, OK.: Hqs., 2059th AW Wing. 1 March 1951. 15 Pages.**
- 30. Sudyam, B. R.; Kent, G. A.; Holzman, B. G.; et al. Operation RANGER Series. Vol. 4: "Program Reports--Gross Weapons Measurements." Los Alamos Scientific Laboratory. Oak Ridge, TN.: AEC, Technical Information Service. WT-201. June 1952. 267 Pages.***
- 31. Trexler, C. E., Maj., USAF. "Decontamination of Aircraft--Operation RANGER." Air Force, Office of Atomic Energy. Washington, D.C.: Air Force, Office of Atomic Energy. 1951. 91 Pages.***
- 32. Tyler, C. L. Operation RANGER Series. Vol. 6: "Administrative Summary Report." Los Alamos Scientific Laboratory. Los Alamos, NM.: University of California; LASL. WT-205. July 1952. 57 Pages. (A04) AD/A078 580.*/**
- 33. Wilson, R. C., Maj. Gen., USAF. Letter to the Director Military Application Division, Subject: Air Support Activities. Air Force, Deputy Chief of Staff, Atomic Energy. Washington, D.C. 22 January 1951. 1 Page.**
- 34. Wolfe, R. D., LTC., USA. "Informal Report--Operation RANGER." Navy. San Francisco, CA.: Naval Radiological Defense Laboratory. 2 March 1951. USNRD-AD-319(C). 59 Pages.***
- 35. York, Herbert T. [Compiler]. <u>Arms Control: Readings from</u> <u>Scientific American</u>. San Francisco, CA: W.H. Truman and Co. 1973. 427 Pages.

*Available from NTIS; order number appears before the asterisk. **Available at CIC.

***Not available, see Availability Information page.

****Requests subject to Privacy Act restrictions.

- 36. <u>The Airman's Guide</u>. Civil Aeronautics Administration and US Air Force. Harrisburg, PA: Military Services Publishing Co. 1950. 250 Pages.
- 37. Brady, William J. [Phone Conversation between Jay Brady, REECo, and Stephen Rohrer, JRB, Subject: Radiation Safety at RANGER.] March 1, 1982.***
- 38. Fackler, P. H. Interview with Colonel Paul Fackler, USAF (Retired). April 24, 1980.***

*Available from NTIS; order number appears before the asterisk. **Available at CIC. ***Not available, see Availability Information page.

****Requests subject to Privacy Act restrictions.

. •

.

-

DEPARTMENT OF DEFENSE Armed Forces Staff College ATTN: Library Assistant Secretary of Defense, Public Affairs ATTN: PAO Defense Nuclear Agency ATTN: PAO ATTN: GC ATTN: BA 5 cy ATTN: NTPR 25 cy ATTN: TITL Defense Technical Information Center 12 cy ATTN: DD Field Command Defense Nuclear Agency ATTN: FCLS ATTN: FCTT, W. Summa ATTN: FCLS, Maj D. Norton ATTN: FCTT, G. Ganong Interservice Nuclear Weapons School ATTN: TTV National Defense University ATTN: ICAF Tech Library Assistant to the Secretary of Defense Atomic Energy ATTN: Military Applications ATTN: Executive Assistant DEPARTMENT OF THE ARMY Army Library ATTN: Military Doc Sec Army Nuclear Test Personnel Review 2 cy ATTN: DAAG-AMR-R TAGO U.S. Army Center of Military History ATTN: DAMH-HSO U.S. Army Chemical School ATTN: ATZN-CM-CS ATTN: ATZN-CM-AL U.S. Army Comd & General Staff College ATTN: Library U.S. Army War College ATTN: Library U.S. Army Nuclear & Chemical Agency ATTN: Library DEPARTMENT OF THE NAVY Aviation History Unit Department of the Navy ATTN: Library Bureau of Medicine and Surgery Department of the Navy ATTN: Asst for Med Surgery

DEPARTMENT OF THE NAVY (Continued)

James Carson Breckinridge Library Department of the Navy ATTN: Library Div Marine Corps Nuclear Test Personnel Review ATTN: Code MSRB-6C Merchant Marine Academy ATTN: Director of Libraries Naval Aviation School Command ATTN: Library Naval Hospital Corps School ATTN: Library Naval Ocean Systems Center ATTN: Library Naval Oceanographic Office ATTN: Code 025, Historian Naval Postgraduate School ATTN: Code 1424, Library Naval Research Laboratory ATTN: Library Naval School Naval Construction Battalion Center ATTN: Commanding Officer Naval School of Health Sciences ATTN: Library Naval Sea Systems Command ATTN: Nuclear Technology Div Naval Surface Weapons Center ATTN: Library Naval War College ATTN: Professor 8 Libraries Naval Weapons Center ATTN: Code 233 Naval Weapons Evaluation Facility ATTN: Library Navy Dept Library ATTN: Librn Navy Nuclear Power School ATTN: Library Navy Nuclear Test Personnel Review 2 cy ATTN: W. Loeffler U.S. Naval Academy Nimitz Library ATTN: Documents & Reports Dept Marine Corps Base ATTN: Document Custodian

DEPARTMENT OF THE NAVY (Continued) Office of the Judge Adv Gen Department of the Navy ATTN: Code 73 Marine Corps Historical Center 2 cy ATTN: Code HDH-2 U.S. Merchant Marine Academy ATTN: Librn U.S. Naval Air Station Library Department of the Navy ATTN: Library DEPARTMENT OF THE AIR FORCE Academy Library DFSELD U.S. Air Force Academy ATTN: Library Aerospace Defense Command ATTN: Historian Air Force Communications Command ATTN: Historian Air Force Institute of Technology ATTN: Library Air Force Logistics Command ATTN: Historian Air Force Nuclear Test Personnel Review ATTN: HQ USAF/SGES Air Force School of Aerospace Medicine ATTN: Strughold Library Air Force Systems Command ATTN: Historian Air Force Technical Applications Center ATTN: Historian Air Force Weapons Laboratory Air Force Systems Command ATTN: Tech Library Air National Guard ATTN: Historian Air Training Command ATTN: Historian Air University Library Department of the Air Force ATTN: AUL-LSE Military Air Lift Command ATTN: Historian Commander-in-Chief Pacific Air Forces ATTN: Historian Tactical Air Command Department of the Air Force ATTN: Historian

DEPARTMENT OF THE AIR FORCE (Continued) Strategic Air Command Department of the Air Force ATTN: NRI-STINFO Library ATTN: Historian U.S. Air Force Occupational & Env Health Lab ATTN: NTPR DEPARTMENT OF ENERGY Department of Energy ATTN: OMA Department of Energy Nevada Operations Office ATTN: Health Physics Div 2 cy ATTN: R. Nutley Department of Energy Human Health & Assessments Division ATTN: EV-31 OTHER GOVERNMENT AGENCIES Centers for Disease Control U.S. Public Health Service ATTN: G. Caldwell Central Intelligence Agency ATTN: Office of Medical Services Department of Health & Human Svcs ATTN: Office of General Counsel Exec Ofc of The President Management & Budget Off Lib ATTN: Librn Library of Congress ATTN: Library Service Division ATTN: Science & Technology Div ATTN: Serial & Govt Publication National Atomic Museum ATTN: Historian Department of Commerce National Bureau of Standards ATTN: Librn National Technical Information Service 12 cy ATTN: Customer Services Occupational Safety & Health Admin ATTN: C. Wright Office of Health & Disability (ASPER) ATTN: R. Copeland Ofc of Workers Compensation Program Department of Labor ATTN: R. Larson U.S. Coast Guard Academy Library ATTN: Librn U.S. House of Representatives ATTN: Committee on Armed Svcs

OTHER GOVERNMENT AGENCIES (Continued) U.S. House of Representatives Committee on Interstate & Foreign Commerce ATTN: Subcommittee on Health & Envir U.S. Military Academy ATTN: Director of Libraries U.S. Senate Committee on Armed Services ATTN: Committee on Veterans Affairs U.S. Senate ATTN: Committee on Veterans Affairs Veterans Administration-RO Providence, RI ATTN: Director Veterans Administration-RO Montgomery, AL ATTN: Director Veterans Administration-RO Anchorage, AK ATTN: Director Veterans Administration-RO Phoenix, AZ ATTN: Director Veterans Administration-RO Little Rock, AR ATTN: Director Veterans Administration-RO Los Angeles, CA ATTN: Director Veterans Administration-RO San Francisco, CA ATTN: Director Veterans Administration-RO Denver, CO ATTN: Director Veterans Administration-RO Hartford, CT ATTN: Director Veterans Administration-RO Wilmington, DE ATTN: Director Veterans Administration-OFC Central Washington, D. C. ATTN: Dept Veterans Benefit, Central Ofc ATTN: Director ATTN: Board of Veteran Appeal Veterans Administration-RO St. Petersburg, FL ATTN: Director Veterans Administration-RO Atlanta, GA ATTN: Director

Veterans Administration-RO Honolulu, HI ATTN: Director Veterans Administration-RO Chicago, IL ATTN: Director Veterans Administration-RO Seattle, WA ATTN: Director Veterans Administration-RO Indianapolis, IN ATTN: Director Veterans Administration-RO Des Moines, IA ATTN: Director Veterans Administration-RO Wichita, KS ATTN: Director Veterans Administration-RO Louisville, KY ATTN: Director Veterans Administration-RO New Orleans, LA ATTN: Director Veterans Administration-RO Togus, ME ATTN: Director Veterans Administration-RO Baltimore, MD ATTN: Director Veterans Administration-RO Boston, MA ATTN: Director Veterans Administration-RO St. Paul, MN ATTN: Director Veterans Administration-RO Jackson, MS ATTN: Director Veterans Administration-RO Huntington, WV ATTN: Director Veterans Administration-RO St. Louis, MO ATTN: Director Veterans Administration-RO Ft. Harrison, MT ATTN: Director National Archives ATTN: Librn

OTHER GOVERNMENT AGENCIES (Continued)

OTHER GOVERNMENT AGENCIES (Continued) Veterans Administration-RO Lincoln, NE ATTN: Director Veterans Administration-RO Reno, NV ATTN: Director Veterans Administration-RO Manchester, NH ATTN: Director Veterans Administration-RO Newark, NJ ATTN: Director Veterans Administration-RO Milwaukee, WI ATTN: Director Veterans Administration-RO Albuquerque, NM ATTN: Director Veterans Administration-RO Buffalo, NY ATTN: Director Veterans Administration-RO New York, NY ATTN: Director Veterans Administration-RO Winston-Salem, NC ATTN: Director Veterans Administration-RO Fargo, ND ATTN: Director Veterans Administration-RO Cleveland, OH ATTN: Director Veterans Administration-RO Muskogee, OK ATTN: Director Veterans Administration-RO Portland, OR ATTN: Director Veterans Administration-RO Pittsburgh, PA ATTN: Director Veterans Administration-RO Philadelphia, PA ATTN: Director Veterans Administration-RO San Francisco, CA ATTN: Director Veterans Administration-RO San Juan, Puerto Rico ATTN: Director

OTHER GOVERNMENT AGENCIES (Continued)

Veterans Administration-RO Columbia, SC ATTN: Director Veterans Administration-RO Sioux Falls, SD ATTN: Director Veterans Administration-RO Houston, TX ATTN: Director Veterans Administration-RO Waco, TX ATTN: Director Veterans Administration-RO Salt Lake City, UT ATTN: Director Veterans Administraiton-RO White River Junction, VT ATTN: Director Veterans Administration-RO Roanoke, VA ATTN: Director Veterans Administration-RO Cheyenne, WY ATTN: Director Veterans Administration-RO San Diego, CA ATTN: Director Veterans Administration-RO Boise, ID ATTN: Director Veterans Administration-RO Detroit, MI ATTN: Director Veterans Administration-RO Nashville, TN ATTN: Director The White House ATTN: Domestic Policy Staff DEPARTMENT OF ENERGY CONTRACTORS Lawrence Livermore National Lab ATTN: Tech Info Dept Library Los Alamos National Lab ATTN: Library ATTN: ADPA MMS 195 Sandia National Lab ATTN: W. Hereford ATTN: Central Library Reynolds Electrical & Engr Co., Inc ATTN: CIC ATTN: W. Brady

OTHER

Adams State College ATTN: Librn Akron Public Library ATTN: librn Alabama State Dept of Archives & History ATTN: Military Records Div University of Alabama ATTN: Reference Dept, Dralier 3 ATTN: Director of Libraries (Reg) University of Alaska Library at Anchorage ATTN: Librn University of Alaska ATTN: Dir of Libraries Albany Public Library ATTN: Librn Alexander City State Jr College ATTN: Librn Allegheny College ATTN: Librn Allen County Public Library ATTN: Librn Altoona Area Public Library ATTN: Librn American Statistics Index Congressional Info Service, Inc ATTN: Cathy Jarvey Anaheim Public Library ATTN: Librn College of Wooster ATTN: Gov Docs Angelo State University Library ATTN: Librn Angelo Iacoboni Public Library ATTN: Librn Anoka County Library ATTN: Librn Appalachian State University ATTN: Library Docs Arizona State University Library ATTN: Librn University of Arizona ATTN: Gov Doc Dept/C. Bower Arkansas College Library ATTN: Library Brooklyn College ATTN: Doc Div

OTHER (Continued) Arkansas Library Comm ATTN: Library Arkansas State University ATTN: Library University of Arkansas ATTN: Gov Docs Div Austin College ATTN: Librn Atlanta Public Library ATTN: Ivan Allen Dept Atlanta University ATTN: Librn Auburn University Library at Mongomery (Reg) ATTN: Librn C. W. Post Ctr Long Island University ATTN: Librn Bangor Public Library ATTN: Librn Bates College Library ATTN: Librn Baylor University Library ATTN: Docs Dept Beloit College Libraries ATTN: Serials Docs Dept Bemidji State College ATTN: Library State University College ATTN: Gov Docs Akron University ATTN: Gov Docs Boston Public Library (Reg) ATTN: Docs Dept Bowdoin College ATTN: Librn Bowling Green State University ATTN: Lib Gov Docs Services Bradley University ATTN: Librn Brandeis University Library ATTN: Docs Section Brigham Young University ATTN: Librn Brigham Young University ATTN: Docs Collection Brookhaven National Laboratory ATTN: Tech Library

OTHER (Continued) Broward County Library Sys ATTN: Librn Brown University ATTN: Librn Bucknell University ATTN: Reference Dept Buffalo & Erie Co Public Library ATTN: Librn State University Library of California at Fresno ATTN: Library University Library of California at Los Angeles ATTN: Pub Affairs Serv U.S. Docs University of California at San Diego ATTN: Docs Dept State College Library of California at Stanislaus ATTN: Library California State Polytechnic University Library ATTN: Librn California State University at Northridge ATTN: Gov Doc California State Library (Reg) ATTN: Librn California State University at Long Beach Library ATTN: Librn California State University ATTN: Librn California State University ATTN: Librn California University Library ATTN: Gov Pub Dept California University Library ATTN: Librn California University Library ATTN: Gov Docs Dept California University Library ATTN: Docs Sec University of California ATTN: Gov Docs Dept Calvin College Library ATTN: Librn Kearney State College ATTN: Gov Docs Dept Cambria County Library Sys ATTN: Librn Carleton College Library ATTN: Librn

OTHER (Continued) Carnegie Library of Pittsburgh ATTN: Librn Carnegie Mellon University ATTN: Dir of Libraries Carson Regional Library ATTN: Gov Pubs Unit Case Western Reserve University ATTN: Librn Casper College ATTN: Librn University of Central Florida ATTN: Library Docs Dept Central Michigan University ATTN: Library Docs Sec Central Missouri State Univ ATTN: Gov Docs Central State University ATTN: Lib Docs Dept Central Washington University ATTN: Lib Docs Sec Central Wyoming College Library ATTN: Librn Charleston County Library ATTN: Librn Charlotte & Mechlenburg County Public Library ATTN: E. Correll Chattanooga Hamilton County, Bicentennial Library ATTN: Librn Chesapeake Public Library System ATTN: Librn Chicago Public Library ATTN: Gov Pubs Dept State University of Chicago ATTN: Librn Chicago University Library ATTN: Dir of Libraries ATTN: Docs Processing Cincinnati University Library ATTN: Librn Claremont Colleges Libraries ATTN: Doc Collection Clemson University ATTN: Dir of Libraries

OTHER (Continued) Cleveland Public Library ATTN: Docs Collection Cleveland State University Library ATTN: Librn Coe Library ATTN: Docs Div Colgate University Library ATTN: Ref Lib Colorado State University Libraries ATTN: Librn University of Colorado Libraries ATTN: Dir of Libraries Columbia University Library ATTN: Docs Svc Ctr Columbus & Franklin Cty Public Library ATTN: Gen Rec Div Compton Library ATTN: Librn Connecticut State Library (Reg) ATTN: Librn University of Connecticut ATTN: Gov't of Connecticut University of Connecticut ATTN: Dir of Libraries Cornell University Library ATTN: Librn Corpus Christi State University Library ATTN: Librn Culver City Library ATTN: Librn Curry College Library ATTN: Librn University of North Carolina at Asheville ATTN: Librn Dallas County Public Library ATTN: Librn Dallas Public Library ATTN: Librn Dalton Junior College Library ATTN: Librn Dartmouth College ATTN: Librn Davenport Public Library ATTN: Librn Davidson College ATTN: Librn

OTHER (Continued) Dayton & Montgomery City Public Library ATTN: Librn University of Dayton ATTN: Librn Decatur Public Library ATTN: Librn Dekalb Community College So Cpus ATTN: Librn Delaware Pauw University ATTN: Librn University of Delaware ATTN: Librn Delta College Library ATTN: Librn Delta State University ATTN: Librn Denison University Library ATTN: Librn Denver Public Library (Reg) ATTN: Docs Div Dept of Library & Archives (Reg) ATTN: Librn Detroit Public Library ATTN: Librn Burlington Library ATTN · Librn Dickinson State College ATTN: Librn Alabama Agricultural Mechanical University & Coll ATTN: Librn Drake University ATTN: Cowles Library Drew University ATTN: Librn Duke University ATTN: Pub Docs Dept Duluth Public Library ATTN: Docs Sec East Carolina University ATTN: Lib Docs Dept East Central University ATTN: Librn East Islip Public Library ATTN: Librn

OTHER (Continued) East Orange Public Library ATTN: U.S. Gov't Depository East Tennessee State University Sherrod Library ATTN: Docs Dept East Texas State University ATTN: Library Monmouth County Library Eastern Branch ATTN: Librn Eastern Illinois University ATTN: Librn Eastern Kentucky University ATTN: Librn Eastern Michigan University Library ATTN: Library Eastern Montana College Library ATTN: Docs Dept Eastern New Mexico University ATTN: Librn Eastern Oregon College Library ATTN: Librn Eastern Washington University ATTN: Librn El Paso Public Library ATTN: Docs & Geneology Dept Elko County Library ATTN: Librn Elmira College ATTN: Librn Elon College Library ATTN: Librn Enoch Pratt Free Library ATTN: Docs Ofc Emory University ATTN: Librn Evansville & Vanderburgh Cty Public Library ATTN: Librn Everett Public Library ATTN: Librn Fairleigh Dickinson University ATTN: Depository Dept Florida A & M University ATTN: Librn Florida Atlantic University Library ATTN: Div of Pub Docs

OTHER (Continued) Florida Institute of Technology ATTN: Library Florida International University Library ATTN: Docs Sec Florida State Library ATTN: Docs Sec Florida State University ATTN: Librn University of Florida ATTN: Docs Dept Fond Du Lac Public Library ATTN: Librn Ft Hays State University Ft Hays Kansas State College ATTN: Librn Ft Worth Public Library ATTN: Librn Free Public Library of Elizabeth ATTN: Librn Free Public Library ATTN: Librn Freeport Public Library ATTN: Librn Fresno Cty Free Library ATTN: Librn Gadsden Public Library ATTN: Librn Garden Public Library ATTN: Librn Gardner Webb College ATTN: Docs Library Gary Public Library ATTN: Librn Geauga Cty Public Library ATTN: Librn Georgetown University Library ATTN: Gov Docs Room Georgia Institute of Technology ATTN: Librn Georgia Southern College ATTN: Librn Georgia Southwestern College ATTN: Dir of Libraries Georgia State University Library ATTN: Librn

OTHER (Continued) University of Georgia ATTN: Dir of Libraries (Reg) Glassboro State College ATTN: Librn Gleeson Library ATTN: Librn Graceland College ATTN: Librn Grand Forks Public City-County Library ATTN: Librn Grand Rapids Public Library ATTN: Dir of Lib Greenville County Library ATTN: Librn Grinnell College Library ATTN: librn Guam RFK Memorial University Library ATTN: Fed Depository Coll University of Guam ATTN: Librn Gustavus Adolphus College ATTN: Librn South Dakota University ATTN: Librn Hardin-Simmons University Library ATTN: Librn Hartford Public Library ATTN: Librn Harvard College Library ATTN: Dir of Lib Harvard College Library ATTN: Serials Rec Div University of Hawaii Library ATTN: Gov Docs Coll Hawaii State Library ATTN: Fed Docs Unit University of Hawaii at Monoa ATTN: Dir of Libraries (Reg) University of Hawaii Hilo Campus Library ATTN: Librn Haydon Burns Library ATTN: Librn Hennepin County Library ATTN: Gov Docs Henry Ford Community College Library ATTN: Librn

OTHER (Continued) Herbert H. Lehman College ATTN: Lib Docs Div Hofstra University Library ATTN: Docs Dept Hollins College ATTN: Librn Hopkinsville Community College ATTN: Librn Wagner College ATTN: Librn University of Houston Library ATTN: Docs Div Houston Public Library ATTN: Librn Tulane University ATTN: Docs Dept Hoyt Public Library ATTN: Librn Humboldt State College Library ATTN: Docs Dept Huntington Park Library ATTN: Librn Hutchinson Public Library ATTN: Librn Idaho Public Library & Information Center ATTN: Librn Idaho State Library ATTN: Librn Idaho State University Library ATTN: Docs Dept University of Idaho ATTN: Dir of Libraries (Reg) ATTN: Docs Sec University of Illinois Library ATTN: Docs Sec Illinois State Library (Reg) ATTN: Gov Docs Br Illinois University at Urbana-Champaign ATTN: P. Watson Docs Lib Illinois Valley Community College ATTN: Library Illinois State University ATTN: Librn Indiana State Library (Reg) ATTN: Serial Sec Indiana State University ATTN: Docs Library

11

OTHER (Continued) Indiana University Library ATTN: Docs Dept Indianapolis Marion County Public Library ATTN: Social Science Div Iowa State University Library ATTN: Gov Docs Dept Iowa University Library ATTN: Gov Docs Dept Butler University ATTN: Librn Isaac Delchdo College ATTN: Librn James Madison University ATTN: Librn Jefferson County Public Library Lakewood Regional Library ATTN: Librn Jersey City State College ATTN: F. A. Irwin Library Periodicals Doc Sec Johns Hopkins University ATTN: Docs Library La Roche College ATTN: Librn Johnson Free Public Library ATTN: Librn Kalamazoo Public Library ATTN: Librn Kansas City Public Library ATTN: Docs Div Kansas State Library ATTN: Librn Kansas State University Library ATTN: Docs Dept University of Kansas ATTN: Dir of Library (Reg) University of Texas ATTN: Lyndon B. Johnson School of Public Affairs Library Maine Maritime Academy ATTN: Librn

University of Maine ATTN: Librn OTHER (Continued) Kent State University Library ATTN: Docs Div Kentucky Dept of Library & Archives ATTN: Docs Sec University of Kentucky ATTN: Gov Pub Dept ATTN: Dir of Lib (Reg) Kenyon College Library ATTN: Librn Lake Forest College ATTN: Librn Lake Sumter Community College Library ATTN: Librn Lakeland Public Library ATTN: Librn Lancaster Regional Library ATTN: Librn Lawrence University ATTN: Docs Dept Brigham Young University ATTN: Docs & Map Sec Lewis University Library ATTN: Librn Library and Statutory Dist & Svc 2 cy ATTN: Librn Earlham College ATTN: Librn Little Rock Public Library ATTN: Librn Long Beach Public Library ATTN: Librn Los Angeles Public Library ATTN: Serials Div U.S. Docs Louisiana State University ATTN: Gov Doc Dept ATTN: Dir of Libraries (Reg) Louisville Free Public Library ATTN: Librn Louisville University Library ATTN: Librn Hoover Institution ATTN: J. Bingham

OTHER (Continued) Manchester City Library ATTN: Librn Mankato State College ATTN: Gov Pubs University of Maine at Farmington ATTN: Dir of Libraries Marathon County Public Library ATTN: Librn Principia College ATTN: Librn University of Maryland ATTN: McKeldin Library Docs Div University of Maryland ATTN: Librn University of Massachusetts ATTN: Gov Docs Coll Maui Public Library Kahului Branch ATTN: Librn McNeese State University ATTN: Librn Memphis & Shelby County Public Library & Information Center ATTN: Librn Memphis State University ATTN: Librn Mercer University ATTN: Librn Mesa County Public Library ATTN: Librn Miami Dade Community College ATTN: Librn University of Miami Library ATTN: Gov Pubs Miami Public Library ATTN: Docs Div Miami University Library ATTN: Docs Dept University of Santa Clara ATTN: Docs Div Michigan State Library ATTN: Librn Michigan State University Library ATTN: Librn Murray State University Library ATTN; Lib

OTHER (Continued) Michigan Tech University ATTN: Lib Docs Dept University of Michigan ATTN: Acq Sec Docs Unit Middlebury College Library ATTN: Librn Millersville State College ATTN: Librn State University of New York ATTN: Docs Librn Milwaukee Public Library ATTN: Librn Minneapolis Public Library ATTN: Librn University of Minnesota ATTN: Dir of Libraries (Reg) Minot State College ATTN: Librn Mississippi State University ATTN: Librn University of Mississippi ATTN: Dir of Libraries Missouri University at Kansas City General ATTN: Librn University of Missouri Library ATTN: Gov Docs M.I.T. Libraries ATTN: Librn Mobile Public Library ATTN: Gov Info Div Midwestern University ATTN: Librn Montana State Library ATTN: Librn Montana State University Library ATTN: Librn University of Montana ATTN: Dir of Libraries (Reg) Montebello Library ATTN: Librn Moorhead State College ATTN: Library Mt Prospect Public Library ATTN: Gov't Info Ctr

OTHER (Continued) Nassau Library System ATTN: Librn Natrona County Public Library ATTN: Librn Nebraska Library Community Nebraska Public Clearinghouse ATTN: Librn University of Nebraska at Omaha ATTN: Univ Lib Docs Nebraska Western College Library ATTN: Librn University of Nebraska ATTN: Dir of Libraries (Reg) University of Nebraska Library ATTN: Acquisitions Dept University of Nevada Library ATTN: Gov Pubs Dept University of Nevada at Las Vegas ATTN: Dir of Libraries New Hampshire University Library ATTN: Librn New Hanover County Public Library ATTN: Librn New Mexico State Library ATTN: Librn New Mexico State University ATTN: Lib Docs Div University of New Mexico ATTN: Dir of Libraries (Reg) University of New Orleans Library ATTN: Gov Docs Div New Orleans Public Library ATTN: Librn New York Public Library ATTN: Librn New York State Library ATTN: Docs Control Cultural Ed Ctr State University of New York at Stony Brook ATTN: Main Lib Docs Sec State University of New York Col Memorial Lib at Cortland ATTN: Librn State University of New York ATTN: Lib Docs Sec North Texas State University Library ATTN: Librn

OTHER (Continued) State University of New York ATTN: Librn New York State University ATTN: Docs Ctr State University of New York ATTN: Docs Dept New York University Library ATTN: Docs Dept Newark Free Library ATTN: Librn Newark Public Library ATTN: Librn Niagara Falls Public Library ATTN: Librn Nicholls State University Library ATTN: Docs Div Nieves M. Flores Memorial Library ATTN: Librn Norfolk Public Library ATTN: R. Parker North Carolina Agricultural & Tech State University ATTN: Librn University of North Carolina at Charlotte ATTN: Atkins Lib Doc Dept University Library of North Carolina at Greensboro ATTN: Librn University of North Carolina at Wilmington ATTN: Librn North Carolina Central University ATTN: Librn North Carolina State University ATTN: Librn University of North Carolina ATTN: BA SS Div Docs North Dakota State University Library ATTN: Docs Librn University of North Dakota ATTN: Librn North Georgia College ATTN: Librn Minnesota Div cf Emergency Svcs ATTN: Librn

OTHER (Continued) Northeast Missouri State University ATTN: Librn Northeastern Oklahoma State University ATTN: Librn Northeastern University ATTN: Dodge Library Northern Arizona University Library ATTN: Gov Docs Dept Northern Illinois University ATTN: Librn Northern Michigan University ATTN: Docs Northern Montana College Library ATTN: Librn Northwestern Michigan College ATTN: Librn Northwestern State University ATTN: Librn Northwestern State University Library ATTN: Librn Northwestern University Library ATTN: Gov Pubs Dept Norwalk Public Library ATTN: Librn Northeastern Illinois University ATTN: Library University of Notre Dame ATTN: Doc Ctr Oakland Community College ATTN: Librn Oakland Public Library ATTN: Librn Oberlin College Library ATTN: Librn Ocean County College ATTN: Librn Ohio State Library ATTN: Librn Ohio State University ATTN: Lib Docs Div Ohio University Library ATTN: Docs Dept Oklahoma City University Library ATTN: Librn Oklahoma City University Library ATTN: Librn

Oklahoma Department of Libraries ATTN: U.S. Gov Docs University of Oklahoma ATTN: Docs Div Old Dominion University ATTN: Doc Dept Univ Lib Olivet College Library ATTN: Librn Omaha Public Library Clark Branch ATTN: Librn Onondaga County Public Library ATTN: Gov Docs Sec Oregon State Library ATTN: Librn University of Oregon ATTN: Docs Sec **Ouachita Baptist University** ATTN: Librn Pan American University Library ATTN: Librn Passaic Public Library ATTN: Librn Queens College ATTN: Docs Dept Pennsylvania State Library ATTN: Gov Pubs Sec Pennsylvania State University ATTN: Lib Doc Sec University of Pennsylvania ATTN: Dir of Libraries University of Denver ATTN: Penrose Library Peoria Public Library ATTN: Business, Science & Tech Dept Free Library of Philadelphia ATTN: Gov Pubs Dept Philipsburg Free Public Library ATTN: Library Phoenix Public Library ATTN: Librn University of Pittsburgh ATTN: Docs Office, G8 Plainfield Public Library ATTN: Librn

OTHER (Continued)

OTHER (Continued) Popular Creek Public Library District ATTN: Librn Association of Portland Library ATTN: Librn Portland Public Library ATTN: Librn Portland State University Library ATTN: Librn Pratt Institute Library ATTN: Librn Louisiana Tech University ATTN: Librn Princeton University Library ATTN: Docs Div Providence College ATTN: Librn Providence Public Library ATTN: Librn Public Library Cincinnati & Hamilton County ATTN: Librn Public Library of Nashville and Davidson County ATTN: Librn University of Puerto Rico ATTN: Doc & Maps Room Purdue University Library ATTN: Librn Quinebaug Valley Community College ATTN: Librn Auburn University ATTN: Microforms & Docs Dept Rapid City Public Library ATTN: Librn Reading Public Library ATTN: Librn Reed College Library ATTN: Librn Augusta College ATTN: Librn University of Rhode Island Library ATTN: Gov Pubs Ofc University of Rhode Island ATTN: Dir of Libraries Rice University ATTN: Dir of Libraries Louisiana College ATTN: Librn

OTHER (Continued) Richland County Public Library ATTN: Librn Riverside Public Library ATTN: Librn University of Rochester Library ATTN: Docs Sec University of Rutgers Camden Library ATTN: Librn State University of Rutgers ATTN: Librn Rutgers University ATTN: Dir of Libraries (Reg) Rutgers University Law Library ATTN: Fed Docs Dept Salem College Library ATTN: Librn Samford University ATTN: Librn San Antonio Public Library ATTN: Bus Science & Tech Dept San Diego County Library ATTN: C. Jones, Acquisitions San Diego Public Library ATTN: Librn San Diego State University Library ATTN: Gov Pubs Dept San Francisco Public Library ATTN: Gov Docs Dept San Francisco State College ATTN: Gov Pubs Coll San Jose State College Library ATTN: Docs Dept San Luis Obispo City-County Library ATTN: Librn Savannah Public & Effingham Liberty Regional Library ATTN: Librn Scottsbluff Public Library ATTN: Librn Scranton Public Library ATTN: Librn Seattle Public Library ATTN: Ref Docs Asst

OTHER (Continued) Selby Public Library ATTN: Librn Shawnee Library System ATTN: Librn Shreve Memorial Library ATTN: Librn Silas Bronson Public Library ATTN: Librn Sioux City Public Library ATTN: Librn Skidmore College ATTN: Librn Slippery Rock State College Library ATTN: Librn South Carolina State Library ATTN: Librn University of South Carolina ATTN: Librn University of South Carolina ATTN: Gov Docs South Dakota School of Mines & Technical Library ATTN: Librn South Dakota State Library ATTN: Fed Docs Dept University of South Dakota ATTN: Docs Librn South Florida University Library ATTN: Librn Southeast Missouri State University ATTN: Librn Southeastern Massachusetts University Library ATTN: Docs Sec University of Southern Alabama ATTN: Librn Southern California University Library ATTN: Docs Dept Southern Connecticut State College ATTN: Library Southern Illinois University ATTN: Librn Southern Illinois University ATTN: Docs Ctr Southern Methodist University ATTN: Librn University of Southern Mississippi

ATTN: Library

OTHER (Continued) Southern Oregon College ATTN: Library Southern University in New Orleans Library ATTN: Librn Southern Utah State College Library ATTN: Docs Dept Southwest Missouri State College ATTN: Library University of Southwestern Louisiana Libraries ATTN: Librn Southwestern University ATTN: Librn Spokane Public Library ATTN: Ref Dept Springfield City Library ATTN: Docs Sec St Bonaventure University ATTN: Librn St Joseph Public Library ATTN · Librn St Lawrence University ATTN · Librn St Louis Public Library ATTN · Librn St Paul Public Library ATTN: Librn Stanford University Library ATTN · Gov Docs Dept State Historical Soc Library ATTN: Docs Serials Sec State Library of Massachusetts ATTN· Librn State University of New York ATTN: Librn Stetson University ATTN: Librn University of Steubenville ATTN: Librn Stockton & San Joaquin Public Library ATTN: Librn Stockton State College Library ATTN · Librn Albion College ATTN: Gov Docs Librn

OTHER (Continued) Superior Public Library ATTN: Librn Swarthmore College Library ATTN: Ref Dept Syracuse University Library ATTN: Docs Div Tacoma Public Library ATTN: Librn Hillsborough County Public Library at Tampa ATTN: Librn Temple University ATTN: Librn Tennessee Technological University ATTN: Librn University of Tennessee ATTN: Dir of Libraries College of Idaho ATTN: Librn Texas A & M University Library ATTN: Librn University of Texas at Arlington ATTN: Library Docs University of Texas at San Antonio ATTN: Library Texas Christian University ATTN: Librn Texas State Library ATTN: U.S. Docs Sec Texas Tech University Library ATTN: Gov Docs Dept Texas University at Austin ATTN: Docs Coll University of Toledo Library ATTN: Librn Toledo Public Library ATTN: Social Science Dept Torrance Civic Center Library ATTN: Librn Traverse City Public Library ATTN: Librn Trenton Free Public Library ATTN: Librn Trinity College Library ATTN: Librn Trinity University Library ATTN: Docs Coll

OTHER (Continued) Tufts University Library ATTN: Docs Dept University of Tulsa ATTN: Librn UCLA Research Library ATTN: Pub Affairs Svc/U.S. Docs Uniformed Services University of the Health Sciences ATTN: LRC Library University Libraries ATTN: Dir of Lib University of Maine at Oreno ATTN: Librn University of Northern Iowa ATTN: Library Upper Iowa College ATTN: Docs Coll Utah State University ATTN: Librn University of Utah ATTN: Special Collections University of Utah ATTN: Dir of Libraries ATTN: Dept of Pharmacology Utica Public Library ATTN: Librn Valencia Library ATTN: Librn Valparaiso University ATTN: Librn Vanderbilt University Library ATTN: Gov Docs Sec University of Vermont ATTN: Dir of Libraries Virginia Commonwealth University ATTN: Librn Virginia Military Institute ATTN: Librn Virginia Polytechnic Institute Library ATTN: Docs Dept Virginia State Library ATTN: Serials Sec University of Virginia ATTN: Pub Docs Volusia County Public Library ATTN: Librn

OTHER (Continued) Washington State Library ATTN: Docs Sec Washington State University ATTN: Lib Docs Sec Washington University Libraries ATTN: Dir of Lib University of Washington ATTN: Docs Div Wayne State University Library ATTN: Librn Wayne State University Law Library ATTN: Docs Dept Weber State College Library ATTN: Librn Wesleyan University ATTN: Docs Librn West Chester State College ATTN: Docs Dept West Covina Library ATTN: Librn University of West Florida ATTN: Librn West Hills Community College ATTN: Library West Texas State University ATTN: Library West Virginia College of Grad Studies Library ATTN: Librn University of West Virginia ATTN: Dir of Libraries (Reg) Westerly Public Library ATTN: Librn Western Carolina University ATTN: Librn Western Illinois University Library ATTN: Librn Western Washington University ATTN: Librn Western Wyoming Community College Library ATTN: Librn Westmoreland City Community College ATTN: Learning Resource Ctr

OTHER (Continued) Whitman College ATTN: Ľibrn Wichita State University Library ATTN: Librn William & Mary College ATTN: Docs Dept Emporía Kansas State College ATTN: Gov Docs Div William College Library ATTN: Librn Willimantic Public Library ATTN: Librn Winthrop College ATTN: Docs Dept University of Wisconsin at Whitewater ATTN: Gov Docs Lib University of Wisconsin at Milwaukee ATTN: Lib Docs University of Wisconsin at Oshkosh ATTN: Librn University of Wisconsin at Platteville ATTN: Doc Unit Lib University of Wisconsin at Stevens Point ATTN: Docs Sec University of Wisconsin ATTN: Gov Pubs Dept University of Wisconsin ATTN: Acquisitions Dept Worcester Public Library ATTN: Librn Wright State University Library ATTN: Gov Docs Librn Wyoming State Library ATTN: Librn University of Wyoming ATTN: Docs Div Yale University ATTN: Dir of Libraries Yeshiva University ATTN: Librn Yuma City County Library ATTN: Librn Simon Schwob Mem Lib, Columbus Col ATTN: Librn

DEPARTMENT OF DEFENSE CONTRACTORS

Advanced Research & Applications Corp ATTN: H. Lee JAYCOR

ATTN: A. Nelson 10 cy ATTN: Health & Environment Diy

Kaman Tempo ATTN: DASIAC ATTN: E. Martin

Kaman Tempo ATTN: R. Miľler

Science Applications, Inc JRB Associates Div 10 cy ATTN: L. Novotney

DEPARTMENT OF DEFENSE CONTRACTORS (Continued)

Kaman Tempo ATTN: C. Jones National Academy of Sciences ATTN: C. Robinette ATTN: Med Follow-up Agency ATTN: Nat Mat Advisory Bd Pacific-Sierra Research Corp ATTN: H. Brode, Chairman SAGE Science Applications, Inc ATTN: Tech Lib R & D Associates

ATTN: P. Haas

(1) A start of the start of

